

Central Virginia Transportation
Planning Organization

Central Virginia Transportation Improvement Program Fiscal Years 2024-2027

DRAFT

Document Available for Public Comment April 14 – May 14, 2023 Public Hearing: 4:00 p.m. May 18, 2024

Prepared by the Central Virginia Planning District Commission for the Central Virginia Transportation Planning Organization with cooperative assistance from the Virginia Department of Transportation, the Virginia Department of Rail & Public Transportation, the Lynchburg Regional Airport, the Greater Lynchburg Transit Company, the City of Lynchburg, the Counties of Amherst, Bedford and Campbell, and the Town of Amherst through their participation on the Transportation Technical Committee.

This document was funded in part by the Federal Highway Administration, the Federal Transit Administration, the Virginia Department of Transportation and the Virginia Department of Rail and Public Transportation.

Table of Contents

SECTION 1: Narrative	4
Introduction	4
What is the Central Virginia Transportation Planning Organization?	4
Purpose and Powers	5
Central Virginia TPO Urbanized Area	5
CVTPO Staff	6
The Central Virginia Planning District Commission	6
Regional Consensus	7
Project Chart Summary	8
Primary, Secondary, and Urban Category Project Chart	8
Project Group Listings Chart	9
Grouped Projects Chart Shown in Appendix A	9
Glossary of Terms Used in Project Charts	10
SECTION 2: Financial Plan	12
Introduction	12
Funding Sources	13
Financial Assumptions	14
Highway Projects	14
SECTION 3: Highway Transportation Improvement Program	15
Interstate Projects	15
Primary Projects	15
Secondary Projects	16
Urban Projects	16
Project Groupings	18
SECTION 4: Public Transportation & Transportation Demand Managem	ent (TDM) Projects.20
Public Transportation Performance Measures	20
Transit Projects	22

SECTION 5: Six-Year Airport Project Grant Fund	278
APPENDIX A: Projects by Grouping	29
Construction: Bridge Rehabilitation/Replacement/Reconstruction	29
Construction: Rail	29
Construction: Safety/ITS/Operational Improvements	30
Construction: Transportation Enhancement/Byway/Non-Traditional	33
Maintenance: Preventive Maintenance and System Preservation	34
Maintenance: Preventative Maintenance for Bridges	34
Maintenance: Traffic and Safety Operations	35
APPENDIX B: Statement of Certification and Resolution of Adoption	36
APPENDIX C: Performance Based Planning and Programming	
Safety Performance Measures	40
Performance Targets	40
Connection to Other Performance Based Planning Documents	41
Funding for Safety Projects	42
How do Safety Projects get selected for Inclusion in the STIP?	43
Transit Asset Management	43
Pavement and Bridge Performance Measures	44
Performance Targets	44
Background/History	44
Connection to Other Performance Based Planning Documents	45
Funding for Pavement and Bridge Projects	45
How do Pavement and Bridge Projects get selected for Inclusion in the STIP?	46
Highway System Performance	47
Performance Targets	47
Connection to Other Performance Based Planning Documents	47
Funding for Highway System Performance Projects	48
How do Highway System Performance Projects Get Selected for Inclusion in the ST	TP?48

SECTION 1: Narrative

Introduction

The Central Virginia Transportation Improvement Program (CVTIP) is the Central Virginia Transportation Organization's (CVTPO) mechanism for allocating its limited transportation resources among the various needs of the area. It is a four–year program that addresses the immediate funding needs for transportation systems management (TSM) and operations. It also addresses the immediate funding needs for the transportation projects drawn from the Virginia Department of Transportation's Six-Year Improvement Program, public transit agencies, Lynchburg Regional Airport's Capital Improvement Plans and the Central Virginia Long Range Transportation Plan.

The CVTIP FY 2024-2027 begins on October 1, 2024 and is applicable until September 30, 2027. Section 3 is made up of the current projects, projects from the CVTIP FY 2018-2021 that have not yet been closed out, and new projects for which VDOT expects to receive funding. Section 4 includes public transit agencies that will receive federal obligations in the coming four-year period. Section 5 gives an overview of airport facilities that are receiving federal obligations in the coming four-year period.

Required by federal law, the Long-Range Transportation Plan (LRTP) is the document that directs transportation decisions over a minimum 20-year horizon. The CVTIP 2024-2027 represents the programmed implementation of selected recommendations from the CVTPO's most recently adopted Long-Range Transportation Plan. The projects listed in the CVTIP FY 2024-2027 encompass bridge rehabilitation and replacement, roadway widening, computerized signal systems, roadway construction, intersection improvements and public transit capital and operating expenditures, and airport expenditures. Through the projects listed in the CVTIP FY 2024-2027, the CVTPO member jurisdictions and the state and federal transportation agencies hope to create a more effective transportation system to serve the Central Virginia urbanized area.

What is the Central Virginia Transportation Planning Organization?

The Central Virginia Transportation Planning Organization (CVTPO) is the forum for cooperative transportation decision-making among the City of Lynchburg and sections of Bedford County, Campbell County, and Amherst County along with state and federal transportation officials.

The CVTPO considers:

- Long-range regional projects and combines public input, technical data, and agency collaboration to develop forward-thinking solutions.
- Carrying out a continuing, cooperative and comprehensive transportation planning and programming process (3-C Process).
- Transportation planning activities of the various transportation-related agencies that have both a direct and indirect impact on the Long-Range Plan and Transportation Improvement Program.

Originally known as the Central Virginia Transportation Planning Council and subsequently as the Central Virginia Metropolitan Planning Organization, the TPO was established pursuant to a cooperative agreement executed on September 13, 1979 (as amended or updated), by the City of Lynchburg and the Counties of Amherst, Bedford and Campbell, as authorized under Title 33.2, Subtitle IV, Chapter 32 of the Code of the Commonwealth of Virginia. On November 27, 1979, the organization was designated by the Governor of the Commonwealth of Virginia as the Metropolitan Planning

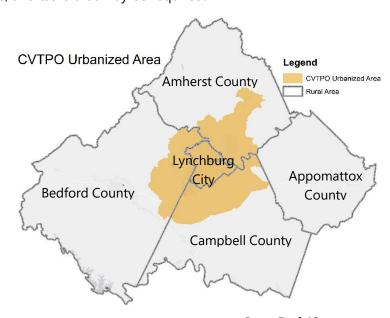
Organization (MPO) for the Greater Lynchburg Area Transportation Study, also known as the Central Virginia TPO Urbanized Area (hereinafter also referred to as the "urbanized area" or "study area").

Purpose and Powers

The TPO is the policy decision-making body for the purpose of carrying out the continuing, cooperative, comprehensive (3-C) transportation planning and programming process as defined in the United States Code Title 23, Section 134 and Title 49 Section 1607; and in accordance with the constitution and statutes of the Commonwealth of Virginia, particularly Title 33, Chapter 32 of the Code of Virginia. In carrying out its responsibilities, the TPO:

- Establishes policy for the continuing, comprehensive and cooperative (3-C) transportation planning process.
- Develops the long-range transportation plan (LRTP) for the study area known as the Central Virginia TPO Urbanized Area.
- Reviews the LRTP for the study area on an annual basis.
- Updates the LRTP no less frequently than every five years.
- Recommends action by other appropriate agencies.
- Coordinates and conducts transportation planning and conceptual design studies with local governments, transit providers, and state/federal agencies.
- Revises the Central Virginia TPO Urbanized Area.
- Develops, in coordination with local governments and the state/federal partners, socioeconomic data for the regional traffic model.
- Reviews systems and proposals required by federal and state agencies.
- Develops and approves the annual planning and programming documents as described in the U.S. Department of Transportation regulations, as amended.
- Performs other studies, reviews, evaluations, and tasks that may be required.

Central Virginia TPO Urbanized Area The CVTPO TIP must include all of the federally funded or regionally significant transportation projects that are located within the CVTPO Urbanized area. The urbanized area must encompass the existing urbanized area as defined by the United States Census, as well as the adjacent areas anticipated to be included in the defined urbanized area boundaries in the next twenty years. For the CVTPO, this area includes all of the City of Lynchburg and Town of Amherst, and portions of Amherst, Bedford and Campbell Counties.



CVTPO Staff

The CVTPO is staffed by the Central Virginia Planning District Commission (PDC #11) which was formed in 1969 and covers the City of Lynchburg and the Counties of Amherst, Appomattox, Bedford, and Campbell.

The Central Virginia Planning District Commission

The Central Virginia Planning District Commission (CVPDC) is established under section 15.2-4200 of the Code of Virginia as one of 21 planning districts which serve the local governments of the Commonwealth. The CVPDC works to provide services for member localities and identify and develop opportunities for coordination among the region's local governments. Additionally, the CVPDC encourages and facilitates collaboration among local governments in addressing challenges and opportunities of greater-than-local significance. Areas where the CVPDC is active in the region include: Consolidated Services, Regional Initiatives, Community Development, and Transportation.

The purpose of planning district commissions, as set out in the Code of Virginia, Section 15.2-4207, is "...to encourage and facilitate local government cooperation and state-local cooperation in addressing, on a regional basis, problems of greater than local significance. The cooperation resulting from this chapter is intended to facilitate the recognition and analysis of regional opportunities and take account of regional influences in planning and implementing public policies and services.

The planning district commission shall also promote the orderly and efficient development of the physical, social and economic elements of the district by planning, and encouraging and assisting localities to plan for the future."

Virginia's PDCs provide a variety of technical and program services to member local governments. They include grant application assistance, management services for program implementation, land use planning services and mapping. The merging of mapping and information services has created the field of geographic information systems, where PDC's often lead the way. Transportation planning is another role for PDCs, who may deal with highway development, ridesharing, airport planning, and specialized transit.

For the Commonwealth, PDCs serve as an accessible network that gives quick and complete statewide coverage. Each serves as the Affiliate State Data Center for the region. In this role they provide important information to businesses as well as citizens. PDCs are the regional contact for the Commonwealth Intergovernmental Review Process and provide input for a host of agencies and commissions.

The program work of PDCs has been meeting the needs of local and state government for the last 50 years. Within their region they may serve to build regional approaches to issues like economic development, solid waste management and legislative priorities. In other states, organizations like PDCs are known as regional councils, regional commissions, and councils of government. One important duty of the PDC's is to create a strategic plan for their region of service. This plan is created in cooperation with local governments, businesses, citizen organizations, and other interested parties. The plan is intended to help promote the orderly and efficient development of the PDC by stating goals and objectives, strategies to meet those goals, and mechanisms for measuring progress.

Regional Consensus

The production of the CVTIP 2024-2027 is the culmination of the transportation planning process and represents a consensus among state, regional, and local officials as to projects selected for implementation. A project's inclusion in the TIP signifies regional agreement on the priority of the project and establishes eligibility for federal funding.

After the CVTIP 2024-2027 is approved by the CVTPO, it is submitted to the Virginia Department of Transportation (VDOT) for inclusion in the Statewide Transportation Improvement Program (STIP), which is then submitted to Federal Highway Administration (FHWA) and Federal Transit Administration (FTA) for approval. The inclusion of projects from the Long-Range Transportation Plan into the TIP is based on the priority listing developed in that plan (which is revised as conditions warrant) and modified by financial constraints. Once projects are listed in the CVTIP 2024-2027, they may be amended or deleted as conditions warrant.

The agencies involved in the development this program, through their participation on the Central Virginia Transportation Planning Organization and its Transportation Technical committee are:

Town of Altavista*
Town of Brookneal*
Amherst County
Town of Amherst
Appomattox County*
Town of Appomattox*
Bedford County
Town of Bedford*

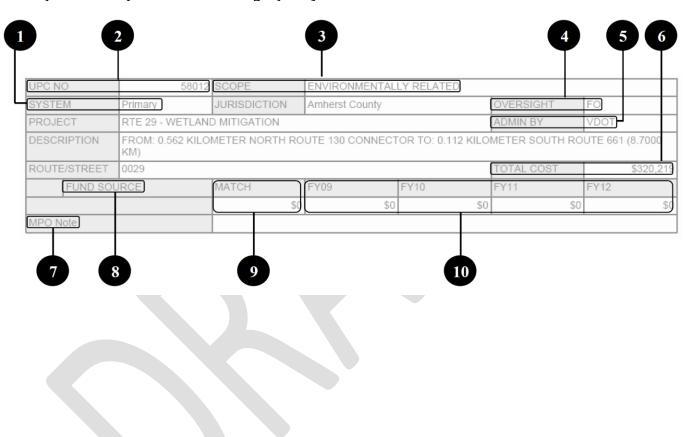
Campbell County
City of Lynchburg
Greater Lynchburg Transit Company
Lynchburg Regional Airport
Liberty University**
Virginia Department of Transportation
Virginia Department of Rail & Public
Transportation

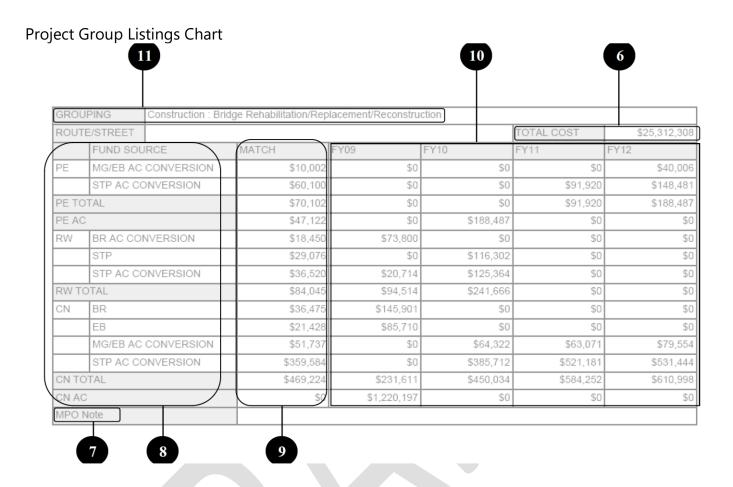
In keeping with the CVTPO's efforts to encourage public participation in the planning process, the CVTPO will hold a public comment period between April and May 11, with a public hearing to be held on May 18, 2023, in order to receive input, suggestions and comments pertaining to the proposed CVTIP FY 2024-2027.

Project Chart Summary

Each project listing in the CVTIP FY 2024-2027 has an information chart. The information for the projects listed in the Primary, Secondary and Urban categories appears in the chart format shown below. Project group listing charts and the associated project detail from Appendix A is shown on the following page. These project listings are provided to the TPO by the Virginia Department of Transportation. Definitions for the numbered terms appear in the corresponding Glossary of Terms table.

Primary, Secondary, and Urban Category Project Chart





Grouped Projects Chart Shown in Appendix A



RTE 659 - RECONSTRUCTION AND BRIDGE OVER RUTLEDGE CREEK

FROM: ROUTE T-606 TO: 0.090 KM WEST NORFOLK SOUTHERN RAILWAY (1.6200 KM)

Glossary of Terms Used in Project Charts

OBJECT "	TERM	DEFINITION						
#	Constant	Indicates which system, program, or mode of transportation the project						
1	System		, , ,					
			Interstate, Primary, Seco or Miscellaneous	maary, Orban,	Rail, Transportation			
2	UPC No.			ianad ta aad	project et its			
2	OPC NO.		oject Code. Number ass	-				
2	Carra		and remains with the pr	•				
3	Scope	This is a brief statement regarding the nature of the project FO: Indicates Federal Oversight in the project construction contracting						
4	Federal Oversight		-	ne project cor	istruction contracting			
	Indicator (FO & NFO)	and manage						
	NFO)				ruction contracting and			
			nt issues and does not a					
			ess for transportation pr	-	•			
			on projects must include					
			regardless of whether th		_			
5	Admin Dv		contracting and manag that is administrating th					
6	Admin By			 				
	Project Cost		tion of all shares to the		· — —			
7	MPO/TPO Note				xplanation for a project.			
8	Fund Source	•	program which is the pri	•				
		AC	VA funding sources are Advance Construction	M	Urban Funds			
		AC	Funds	IVI	Orban Funus			
		AC	Breakdown of the	MG/EB	Minimum Guarantee &			
		Conversion	allocated amount of	,,,,,,,,,,,,,,,,,,,,,,,,,,,,,,,,,,,,,,,	Equity Bonus Funds			
			the advance					
			construction (AC)					
		BR	Bridge Replacement	NHS	National Highway			
			Funds		System Funds			
		BR-OS	Bridge off -system	PPTA	Public Private			
			Funds for Secondary Road Projects		Transportation Act of 1995			
		СМ	Congestion Mitigation	RRP	Railway-Highway			
			and Air Quality Funds	1	Crossing Funds			
		EB	Equity Bonds	RSTP	Regional Surface			
					Transportation			
					Program			
		EN/TA	Transportation	S	State Construction			
			Enhancement/ Alternatives Funds		Funds Only			
		HES	Hazard Elimination	STP	Surface Transportation			
		1123	Funds		Program Funds			
		HSIP	Highway Safety	STP/RR	Surface Transportation			
			Improvement Program		Program and Railroad			
			Funds		Funds			
		нмо	Highway Maintenance	STP	Surface Transportation			
			& Operating Funds	Statewide	Program Funds			
		HPD	High Priority Funds	TDM	Transportation			
					Demand Management			

		IM	Interstate Maintenance	VTA	Virginia Transportation					
			Funds		Act					
9	Match	Most federa	I fund sources require a	match of som	ne sort; most often 80-					
		20 i.e. the fe	deral government reimb	ourses 80% of	the total cost. For a					
		full chart of	match requirements, ple	ase refer to th	ne Funding Sources					
		and Funding	Ratios section of this d	ocument.	-					
10	Current and Future	The budget	for the indicated phase	of work provid	ded by the indicated					
	Obligation	funding sou	rce.							
11	Grouping	This indicate	s the group in which the	e project falls.	For more information					
		about the gr	oups, please refer to the	e TIP Format s	ection of this					
		document.								
12	Estimate	The cost estimate reflects the current estimate for the listed phase of								
		the project.		·						

AGENCY	AGENCY ABBREVIATIONS								
CVTPO	Central Virginia Transportation Planning	GLTC	Greater Lynchburg Transit Company						
(TPO)	Organization								
FAA	Federal Aviation Administration	MPO	Metropolitan Planning Organization						
FHWA	Federal Highway Administration	VDOT	Virginia Department of Transportation						
FTA	Federal Transit Administration	VDRPT	Virginia Department of Rail and Public						
			Transportation						

OTHER AB	OTHER ABBREVIATIONS								
CFR	Code of Federal Regulations	PE	Preliminary Engineering						
CE	Categorical Exclusion	RTE	Route						
CN	Construction	RW	Right of Way						
FAST	Fixing America's Surface Transportation	SOP	Standard Operating Procedure						
ACT	Act								
FO, NFO	Federal Oversight, No Federal	TDM	Transportation Demand Management						
	Oversight								
FY	Funding Year / Fiscal Year	TIP	Transportation Improvement Program						
HWY	Highway	ТО	Total Project Cost						
ITE	Intelligent Transportation System	TSM	Transportation System Management						
MAP-21	Moving Ahead for Progress in the 21st								
	Century Act								

Important points to remember when interpreting the data in the project listing charts:

The TIP deals with fiscal years, not calendar years. As such, the project listing charts summarize planned expenditures for October 1 to September 30. Fiscal year 2024 begins on October 1, 2024.

Expenditures for known programs that did not have specific projects identified at the time this document was developed are not shown, however, they will be amended into the program when the projects are identified.

SECTION 2: Financial Plan

Introduction

The Code of Federal Regulations (23 CFR 450.324(h)) specifies the inclusion of a financial plan in the TIP that shows how the projects or project phases identified in the TIP can reasonably be expected to be implemented, with the available public and private revenues identified. TIP projects or project phases are required to be consistent with the LRTP and must be fully funded in the TIP. To the extent that funding is available or shall be reasonably available, priority projects or project phases have been cooperatively selected for inclusion in this TIP. VDOT, DRPT, GLTC and the CVTPO have cooperatively developed financial forecasts for the TIP based on the latest official planning assumptions and estimates of revenue(s) and cost(s). The financial information is given by funding category for the projects listed and expected to be implemented during the four-year period beginning Fiscal Year 2024.

Some projects listed in the TIP may show \$0 for planned obligations. There are several reasons this may occur and include:

- Project is complete and awaiting closeout;
- Subsequent phases beyond 4 years;
- Information only, funding being pursued;
- Project to be funded from [category] group funding; and
- In addition to construction projects, financial projections have also been made to show revenues for maintaining and operating the region's highway and transit systems during the same 4-year period.

Funded TIP actions typically include, but are not limited to:

- Transportation Studies;
- Ground Transportation System Improvement Projects (fixed-guide, highway, bicycle, pedestrian, commuter lots, etc.);
- Public Transit Systems and Services (components of coordinated human service mobility plans);
- System Maintenance (monitoring, repair and/or replacement of system facilities and support sites; snow removal; mowing; painting; rest area or weigh station sites; etc.); and
- System Operations (ITS-TSM applications; traffic operations such as signalization, signal
 coordination, ramp meters, or message signs; roadside assistance; incident management; for
 the urbanized TMAs, their Congestion Management Process activities; VDOT traffic
 management centers; bridge-tunnel management; toll road or congestion pricing
 management; etc.).

Funding Sources

The TIP funding summary tables summarize by year and by funding source the revenue amounts estimated and committed for fiscal year 2024 - 2024. The tables include expenditures and estimated revenues expected for each funding source and show that the program is financially constrained by year. The financial summary tables are based on total funds available, which include annual allocations of funds including any state and local matching dollars. These revenue sources are all reasonably expected to be made available and committed to the project phase during the programmed year of the TIP. The following provides a general overview of funding programs utilized in the development of the TIP. Note: not all funding sources below are applicable in all projects and geographic areas.

HIGHWAY FUNDING PROGRAMS	
Bridge Rehabilitation and Replacements (BR/BROS)	Provides funding for bridge improvements both on and off the National Highway System (NHS)
Congestion Mitigation and Air Quality Improvement Program (CMAQ)	Provides flexible funding for congestion reduction and air quality improvement projects and programs; funding only available for areas not meeting federal air quality standards or maintenance areas
Demonstration Program (DEMO)	Provides specialized funding to demonstration, priority, pilot, or special interest projects
Highway Safety Improvement Program (HSIP)	Funds projects to reduce traffic fatalities and serious injuries on public roads; set aside for Railway Highway Crossings Program
National Highway Freight Program (NHFP)	Provides funding to improve the movement of freight on the National Highway Freight Network (NHFN)
National Highway System/National Highway Performance Program (NHS/NHPP)	Funds projects to construct new facilities on or improve the condition and performance of the National Highway System (NHS)
Regional Surface Transportation Program	Provides funding for a broad range of capacity, operational, and congestion mitigation related improvements. Allocated directly to the regional MPO.
Surface Transportation Program/Surface Transportation Block Grant Program (STP/STBG)	Provides flexible funding for wide range of eligible projects and programs to address state and local transportation needs
Transportation Alternatives Program/Transportation Alternative Set-Aside (TAP/TA Set-Aside)	Provided for bicycle and pedestrian facilities through the Surface Transportation Block Grant. A set aside from each state's allocation of STBG funds must be used for Transportation Alternatives activities.
Urbanized Area Formula Grants (5307)	Provides funding to public transit systems in large urban areas for capital, planning, job access projects, and some operating expenses such as ADA paratransit and preventive maintenance
Fixed Guideway Capital Investment Grants (5309)	Discretionary program for funding major transit capital projects such as BRT, light rail, and streetcars
Enhanced Mobility of Seniors and Individuals with Disabilities (5310)	Program to assist local transit agencies, governments, and nonprofit groups in meeting needs of elderly and persons with disabilities
Rural Area Formula Grants (5311)	Provides funding for capital, planning and operating assistance to support public transportation in small urban and rural areas under 50,000 in population
State of Good Repair Formula Program (5337)	Provide capital assistance for maintenance, replacement, and rehabilitation of existing fixed guideway (e.g., rail lines, bus lanes) facilities to maintain state of good repair

HIGHWAY FUNDING PROGRAMS	
Bus and Bus Facilities Formula Program (5339a)	Provides funding to transit agencies and states to replace, rehabilitate and purchase buses and related equipment and to construct bus-related facilities
Bus and Bus Facilities Discretionary Grants (5339b)	Discretionary component of the program to fund the same bus and bus facility improvements; includes Low or No Emissions Bus Program

Financial Assumptions

The TIP financial plan is required to include only committed and/or reasonably available transportation funding sources. The estimates on funding sources and costs are based on reasonable financial principles and recent information. The financial estimates for both revenues and costs are given in year of expenditure dollars and reflect growth and inflation factors. VDOT cost estimates are from the VDOT Project Cost Estimating System. For projects not administered by the state, cost estimates are developed cooperatively through the CVTPO or responsible local governments and agencies. Maintenance and construction program financial planning assumptions used for the FY24 – FY27 TIP are consistent with assumptions and distribution methodology used for the adopted Transportation Plan.

Highway Projects

Highway Projects FFY 2024 - 2027

	FFY:	2024	FFY	FFY 2025		2026	FFY	2027	TOTAL	
Fund Source	Projected Obligation Authority	Planned Obligation								
Federal	ederal ederal									
BR	\$0	\$0	\$0	\$0	\$100,000	\$100,000	\$859,000	\$859,000	\$959,000	\$959,000
HSIP	(\$244,561)	(\$244,561)	\$1,114,054	\$1,114,054	\$426,195	\$426,195	\$0	\$0	\$1,295,688	\$1,295,688
NHS/NHPP	\$6,910,553	\$6,910,553	\$19,419,181	\$19,419,181	\$0	\$0	\$0	\$0	\$26,329,734	\$26,329,734
STP/STBG	\$10,699,747	\$10,699,747	\$0	\$0	\$0	\$0	\$0	\$0	\$10,699,747	\$10,699,747
Subtotal Federal	\$17,365,739	\$17,365,739	\$20,533,235	\$20,533,235	\$526,195	\$526,195	\$859,000	\$859,000	\$39,284,169	\$39,284,169
Other										
State Match	\$1,950,048	\$1,950,048	\$4,978,579	\$4,978,579	\$47,355	\$47,355	\$0	\$0	\$6,975,982	\$6,975,982
Subtotal Other	\$1,950,048	\$1,950,048	\$4,978,579	\$4,978,579	\$47,355	\$47,355	\$0	\$0	\$6,975,982	\$6,975,982
Total	\$19,315,787	\$19,315,787	\$25,511,814	\$25,511,814	\$573,550	\$573,550	\$859,000	\$859,000	\$46,260,151	\$46,260,151
Federal - ACC (1)										
HSIP	\$256,939	\$256,939	\$89,082	\$89,082	\$0	\$0	\$1,152,631	\$1,152,631	\$1,498,652	\$1,498,652
NHS/NHPP	\$0	\$0	\$2,676,745	\$2,676,745	\$7,996,494	\$7,996,494	\$5,831,803	\$5,831,803	\$16,505,042	\$16,505,042
STP/STBG	\$0	\$0	\$1,341,046	\$1,341,046	\$1,277,110	\$1,277,110	\$1,210,054	\$1,210,054	\$3,828,210	\$3,828,210
Subtotal Federal - ACC (1)	\$256,939	\$256,939	\$4,106,873	\$4,106,873	\$9,273,604	\$9,273,604	\$8,194,488	\$8,194,488	\$21,831,904	\$21,831,904
Statewide and/or Multiple MPO -	Federal (3)									
NHS/NHPP	\$1,031,697	\$1,031,697	\$0	\$0	\$0	\$0	\$0	\$0	\$1,031,697	\$1,031,697
Subtotal Statewide and/or Multiple MPO - Federal (3)	\$1,031,697	\$1,031,697	\$0	\$0	\$0	\$0	\$0	\$0	\$1,031,697	\$1,031,697
Maintenance - Federal (4)									·	
BR	\$2,221,800	\$2,221,800	\$7,472,500	\$7,472,500	\$1,746,850	\$1,746,850	\$0	\$0	\$11,441,150	\$11,441,150
NHS/NHPP	\$818,182	\$818,182	\$818,182	\$818,182	\$4,179,582	\$4,179,582	\$818,182	\$818,182	\$6,634,128	\$6,634,128
STP/STBG	\$32,129,488	\$32,129,488	\$32,562,120	\$32,562,120	\$33,001,475	\$33,001,475	\$33,450,431	\$33,450,431	\$131,143,514	\$131,143,514
Subtotal Maintenance - Federal (4)	\$35,169,470	\$35,169,470	\$40,852,802	\$40,852,802	\$38,927,907	\$38,927,907	\$34,268,613	\$34,268,613	\$149,218,792	\$149,218,792

SECTION 3: Highway Transportation Improvement Program

Interstate Projects

UPC N	0	117220	SCOPE	Safety				
SYSTE	М	Interstate	JURISDICTION	Statewide		OVERSIGHT	NFO	
PROJE	CT	#ITTF21 I-81 OPER	RATIONAL IMPROVE	TIONAL IMPROVEMENTS - PROGRAM UPC ADMIN BY VDOT				
DESCR	RIPTION	FROM: Various TO	ROM: Various TO: Various					
ROUTE	STREET	0081				TOTAL COST		\$9,618,000
	FUND SOU	RCE	MATCH	FY24	FY25	FY26	FY27	
PE	Federal - N	HS/NHPP	\$0	\$118,206	\$0	\$0		\$0
PE AC	Federal - A	C OTHER	\$0	\$9,499,794	\$0	\$0		\$0

UPC N	0	115869	SCOPE	Safety					
SYSTE	M	Interstate	JURISDICTION	Statewide		OVERSIGHT	NFO		
PROJECT #ITTF20 STATEWI		DE TECHNOLOGY FOR OPERATIONS ADMIN BY VDOT							
DESCR	RIPTION	FROM: Various TO:	ROM: Various TO: Various						
ROUTE	STREET	9999				TOTAL COST	\$2,000,000		
	FUND SOU	IRCE	MATCH	FY24	FY25	FY26	FY27		
PE	Federal - N	HS/NHPP	\$0	\$913,491	\$0	\$0	\$0		
PEAC	Federal - A	C OTHER	\$0	\$1,086,509	\$0	\$0	\$(

Primary Projects

UPC N	0	T26574	SCOPE	Bridge Rehab w/o Added Capacity				
SYSTE	M	Primary	JURISDICTION	Campbell County		OVERSIGHT	NFO	
PROJE	PROJECT #BF - LYNCHBURG		S YEAR 5 STRUCTU	IRE RECOATING		ADMIN BY	VDOT	
DESCR	RIPTION							
ROUTE	STREET	WARDS ROAD (00	29)			TOTAL COST	\$959,000	
	FUND SOU	IRCE	MATCH	FY24	FY25	FY26	FY27	
PE	Federal - B	R \$0		\$0	\$0	\$100,000	\$0	
CN	Federal - B	R \$0		\$0	\$0	\$0	\$859,000	

UPC N	0	121775	SCOPE	Safety				
SYSTE	М	Primary	JURISDICTION	Lynchburg District-wide		OVERSIGHT	NFO	
PROJE	CT	#ITTF23 ATSPM O	PERATIONS EVALU	ADMIN BY	VDOT			
DESCR	RIPTION	FROM: VARIOUS 1	O: VARIOUS					
ROUTE	STREET	VARIOUS (9999)				TOTAL COST		\$1,200,000
	FUND SOU	RCE	MATCH	FY24	FY25	FY26	FY27	
PE AC	PE AC Federal - AC OTHER		\$0	\$100,000	\$0	\$0		\$0
CN AC			\$0	\$1,100,000	\$0	\$0		\$0

Secondary Projects

UPC N	0	110390	SCOPE				
SYSTE	M	Secondary	JURISDICTION	Amherst County		OVERSIGHT	NFO
PROJE	CT	#HB2.FY17 RTE 68	2 - RECONSTRUCT	ION GARVEE DEB	T SERVICE	ADMIN BY	VDOT
DESCR	RIPTION						
PROGE	RAM NOTE	GARVEE Debt Service Interest FF	vice Interest FFY25,	\$210,030 GARVEE I /EE Debt Service Int	Debt Service Interes	VEE Debt Service In t FFY26, \$190,713 G tal GARVEE Debt Se	ARVEE Debt
ROUTE	STREET	0682				TOTAL COST	\$4,949,775
	FUND SOU	RCE	MATCH	FY24	FY25	FY26	FY27
PE	Federal - A	CONVERSION	\$0	\$0	\$228,451	\$210,030	\$190,713
	Federal - STP/STBG		\$0	\$233,335	\$0	\$0	\$0
PE TO	PE TOTAL		\$0	\$233,335	\$228,451	\$210,030	\$190,713
PE AC	Federal - A	С	\$0	\$1,457,934	\$0	\$0	\$0

Urban Projects

UPC N	10	110391	SCOPE				_
SYSTE	M	Urban	JURISDICTION	Lynchburg		OVERSIGHT	NFO
PROJE	CT	#HB2.FY17 ODDF6	LL'S RD SEG B2 RI	L'S RD SEG B2 RECON GARVEE DEBT SERVICE ADMIN E			VDOT
DESC	RIPTION						
PROG	RAM NOTE	GARVEE Debt Sen Service Interest FF	vice Interest FFY25,	\$367,407 GARVEE I	Debt Service Interes	RVEE Debt Service t FFY28, \$319,863 G tal GARVEE Debt Se	ARVEE Debt
ROUTE	E/STREET	9999				TOTAL COST	\$13,562,105
	FUND SOL	RCE	MATCH	FY24	FY25	FY26	FY27
PE	Federal - A	C CONVERSION	\$0	\$0	\$412,848	\$367,407	\$319,663
	Federal - STP/STBG		\$0	\$456,096	\$0	\$0	\$0
PE TO	PE TOTAL		\$0	\$456,096	\$412,848	\$367,407	\$319,663
PE AC	Federal - A	С	\$0	\$1,896,945	\$0	\$0	\$0

UPC NO	0	106320	SCOPE	Reconstruction w/ A	Added Capacity		
SYSTE	М	Urban	JURISDICTION	Lynchburg OVERSIGHT NFO			NFO
PROJE	CT	UR-6056 - D/B WID	EN FROM 2 TO 4 L	ANES (GREENVIEW	ADMIN BY	VDOT	
DESCRIPTION FROM: 0.010 MI N MI)			ORTH OF SC 1541 (HERMITAGE RD) T	O: 0.215 MI SOUTH	OF UR-6066 (LEES	VILLE RD) (0.6200
PROGR	RAM NOTE	All funds obligated b	based on current allo	cations/estimate			
ROUTE	STREET	GREENVIEW DRIV	E (6056)			TOTAL COST	\$13,612,461
	FUND SOURCE		MATCH	FY24	FY25	FY26	FY27
			\$0	\$0	\$0	\$0	\$0

UPC N	0	106537	SCOPE	Reconstruction w/ A	Added Capacity			
SYSTE	M	Urban	JURISDICTION	Lynchburg		OVERSIGHT	NFO	
PROJE			DEN FR 2-4 LNS (GREENVIEW DR) DEBT SERVICE			ADMIN BY	VDOT	
DESCR	RIPTION	FROM: SC-1541 (H	ERMITAGE RD) TO	: 0.220Mi. S. UR-60	86 (LEESVILLE RD)	(0.4500 MI)		
ROUTE	STREET	GREENVIEW DRIV	'E (6056)			TOTAL COST		\$8,565,629
	FUND SOU	IRCE	MATCH	FY24	FY25	FY26	FY27	
PE	Federal - A	C CONVERSION	\$0	\$0	\$699,747	\$699,673		\$699,678
	Federal - STP/STBG		\$0	\$699,720	\$0	\$0		\$0
PE TO	PE TOTAL		\$0	\$699,720	\$699,747	\$699,673		\$699,678
PE AC	Federal - A	С	\$0	\$3,521,322	\$0	\$0		\$0

UPC N	0	105515	SCOPE	New Construction F	Roadway		
SYSTE	М	Urban	JURISDICTION	Lynchburg OVERSIGHT FO			
PROJECT RTE 29/480 - D/B INTERCHANGE & EXTENSION (ODD FELLOWS ROAD) ADMIN BY VDOT			VDOT				
DESCRIPTION FROM: 0.48 MI. W. OF ODD FELLOWS ROAD TO: 0.54 MI. E. OF ODD FELLOWS ROAD (1.0220 MI)					MI)		
PROGR	RAM NOTE	All funding obligated	d based on current a	llocations/estimate. I	Linked with UPC 106	533 & 100023	
ROUTE	STREET	RICHMOND HIGH	VAY (6029)			TOTAL COST	\$33,716,693
	FUND SOURCE		MATCH	FY24	FY25	FY26	FY27
			\$0	\$0	\$0	\$0	\$0

UPC N	0	113116	SCOPE	Reconstruction w/ A	Added Capacity		
SYSTE	М	Urban	JURISDICTION	Lynchburg		OVERSIGHT	NFO
PROJE	PROJECT #SMART20 RTE 2		21/501 - INTERSECTION IMPROVEMENT (SPLIT PAIR)			ADMIN BY	Locally
DESCR	DESCRIPTION FROM: BREEZEW		OOD DRIVE TO: RT	E 501 (DESMOND T	. DOSS MEM. EXP.)()	
ROUTE	STREET	ROUTE 501 (LYNC	HBURG EXPRESSWAY) (0221)		TOTAL COST	\$47,282,472	
	FUND SOU	RCE	MATCH	FY24	FY25	FY26	FY27
RW	Federal - S	TP/STBG	\$0	\$5,666,663	\$0	\$0	\$0
RW Federal - AC OTHER AC		\$0	\$4,765,337	\$0	\$0	\$0	
CN AC	Federal - A	COTHER	\$0	\$0	\$32,244,450	\$0	\$0

UPC N	0	100023	SCOPE	New Construction F	Roadway			
SYSTE	М	Urban	JURISDICTION	Lynchburg		OVERSIGHT	NFO	
PROJE	CT.	LYNCHBURG - OD	D FELLOWS/GREE	WS/GREENVIEW - D/B DEVELOPMENT ADMIN BY V			VDOT	
DESCR	DESCRIPTION FROM: VARIOUS TO: VARIOUS							
PROGR	RAM NOTE	Linked with UPC 10	5515 & 106533					
ROUTE	STREET	VARIOUS (0460)				TOTAL COST		\$2,526,865
	FUND SOU	IRCE	MATCH	FY24	FY25	FY26	FY27	
PE	PE Federal - STP/SU		\$0	(\$38,178)	\$0	\$0		\$0
RW	RW Federal - STP/STBG		\$0	\$7,198	\$0	\$0		\$0

UPC N	0	106533	SCOPE	New Construction R	Roadway		
SYSTE	M	Urban	JURISDICTION	Lynchburg		OVERSIGHT	FO
PROJE	CT	RTE 29/460 - INTC	HG & EXT (ODD FELLOWS RD) DEBT SERVICE			ADMIN BY	VDOT
DESCR	DESCRIPTION FROM: VARIOUS TO: Various						
PROGR	RAM NOTE	Linked with UPC 10	6533 & 100023				
ROUTE	ROUTE/STREET VARIOUS (6029)					TOTAL COST	\$37,759,481
	FUND SOU	RCE	MATCH	FY24	FY25	FY26	FY27
PE	Federal - A	CONVERSION	\$0	\$0	\$2,676,745	\$2,676,594	\$2,676,522
	Federal - NHS/NHPP		\$0	\$2,676,581	\$0	\$0	\$0
PE TO	PE TOTAL		\$0	\$2,676,581	\$2,676,745	\$2,676,594	\$2,676,522
PE AC	Federal - A	С	\$0	\$16,173,336	\$0	\$0	\$0

Project Groupings

GROU	PING	Construction : Bridge	e Rehabilitation/Rep	lacement/Reconstru	ction		_
ROUTE	ROUTE/STREET					TOTAL COST	\$111,342,892
	FUND SOURCE		MATCH	FY24	FY25	FY26	FY27
RW	Federal - NHS/NHPP		\$1,058,493	\$4,233,972	\$0	\$0	\$0
CN	Federal - A	C CONVERSION	\$2,118,795	\$0	\$0	\$5,319,900	\$3,155,281
	Federal - N	HS/NHPP	\$4,452,362	\$0	\$17,809,447	\$0	\$0
CN TO	I TOTAL		\$6,571,157	\$0	\$17,809,447	\$5,319,900	\$3,155,281
CN AC			\$0	\$0	\$31,101,682	\$0	\$0

GROU	GROUPING Construction : Rail							
ROUTE	STREET		-		-	TOTAL COST	\$	450,000
	FUND SOU	RCE	MATCH	FY24	FY25	FY26	FY27	
			\$0	\$0	\$0	\$0		\$0

GROU	PING	Construction : Safe	ty/ITS/Operational In	provements			
ROUTE	STREET					TOTAL COST	\$138,967,387
	FUND SOU	IRCE	MATCH	FY24	FY25	FY26	FY27
PE	Federal - H	SIP	\$19,000	\$171,000	\$0	\$0	\$0
PE AC	Federal - A	C OTHER	\$0	\$350,000	\$0	\$0	\$0
RW	Federal - A	C CONVERSION	\$4,156	\$0	\$37,406	\$0	\$0
	Federal - H	SIP	\$11,018	\$31,662	\$67,500	\$0	\$0
	Federal - N	HS/NHPP	\$402,434	\$0	\$1,609,734	\$0	\$0
	Federal - S	TP/STBG	\$53,240	\$212,960	\$0	\$0	\$0
RW TO	TAL		\$470,848	\$244,622	\$1,714,640	\$0	\$0
RW AC	Federal - A	C OTHER	\$0	\$41,563	\$4,484,650	\$0	\$0
CN	Federal - A	C CONVERSION	\$162,361	\$256,939	\$51,676	\$0	\$1,152,631
	Federal - H	SIP	\$113,947	(\$447,223)	\$1,046,554	\$426,195	\$0
	Federal - S	TP/STBG	\$865,488	\$3,461,953	\$0	\$0	\$0
CN TO	TAL		\$1,141,796	\$3,271,669	\$1,098,230	\$426,195	\$1,152,631
CN AC	Federal - A	C OTHER	\$0	\$670,579	\$1,113,945	\$0	\$0

GROUPING Construction : Transportation Alternatives/Byway/Non-Traditional									
ROUTE/STREET		STREET					TOTAL COST		\$2,000,000
	FUND SOURCE		MATCH	FY24	FY25	FY26	FY27		
ſ				\$0	\$0	\$0	\$0		\$0

GROU	GROUPING Maintenance : Preventive Maintenance and System Preservation							
PROGRAM NOTE Funding identified to be obligated districtwide as projects are identified.								
ROUTE	E/STREET				TOTAL COST	\$109,397,318		
	FUND SOURCE		MATCH	FY24	FY25	FY26	FY27	
CN Federal - STP/STBG		\$0	\$26,725,567	\$27,136,691	\$27,554,174	\$27,980,886		

GROU	PING	Maintenance : Prev	entive Maintenance	for Bridges								
PROG	RAM NOTE	Funding identified to	fied to be obligated districtwide as projects are identified.									
ROUTE/STREET					TOTAL COST	\$35,452,434						
	FUND SOU	IRCE	MATCH	FY24	FY25	FY26	FY27					
CN	Federal - AC CONVERSION		\$0	\$281,400	\$485,100	\$1,746,850	\$0					
	Federal - Bi	R	\$0	\$1,940,400	\$6,987,400	\$0	\$0					
	Federal - N	HS/NHPP	\$0	\$818,182	\$818,182	\$4,179,582	\$818,182					
	Federal - S	TP/STBG	\$0	\$3,495,559	\$3,509,232	\$3,523,137	\$3,537,278					
CN TO	TAL		\$0	\$6,535,541	\$11,799,914	\$9,449,569	\$4,355,460					
CN AC	Federal - A	C OTHER	\$0	\$485,100	\$1,746,850	\$1,080,000	\$0					

GROU	GROUPING Maintenance : Traffic and Safety Operations								
PROGR	RAM NOTE	Funding identified to	identified.						
ROUTE	STREET			TOTAL COST	\$7,680,9				
	FUND SOURCE		MATCH	FY24	FY25	FY26	FY27		
CN Federal - STP/STBG		TP/STBG	\$0	\$1,908,362	\$1,916,197	\$1,924,164	\$1,932,2		

SECTION 4: Public Transportation & Transportation Demand Management (TDM) Projects

Public Transportation Performance Measures

The National Transit Asset Management System Final Rule (49 U.S.C 625) specifies four performance measures, which apply to four TAM asset categories: equipment, rolling stock, infrastructure, and facilities. Figure A describes each of these measures.

TAM Performance Measures by Asset Category

Asset Category	Relevant Assets	Measure	Measure Type	Desired Direction
Equipment	Service support, maintenance, and other non-revenue vehicles	Percentage of vehicles that have met or exceeded their ULB	Age-based	Minimize percentage
Rolling Stock	Buses, vans, and sedans; light and heavy rail cars; commuter rail cars and locomotives; ferry boats	Percentage of revenue vehicles that have met or exceeded their ULB	Age-based	Minimize percentage
Infrastructure	Fixed guideway track	Percentage of track segments with performance (speed) restrictions, by mode	Performance- based	Minimize percentage
Facilities	Passenger stations, parking facilities, administration and maintenance facilities	Percentage of assets with condition rating lower than 3.0 on FTA TERM Scale	Condition- based	Minimize percentage

FTA = Federal Transit Administration. TAM = Transit Asset Management. TERM = Transit Economic Requirements Model. ULB = Useful Life Benchmark.

Two definitions apply to these performance measures:

- **Useful Life Benchmark (ULB)** "The expected lifecycle of a capital asset for a particular transit provider's operating environment, or the acceptable period of use in service for a particular transit provider's operating environment." For example, FTA's default ULB of a bus is 14 years.
- FTA Transit Economic Requirements Model (TERM) Scale—A rating system used in FTA's TERM to describe asset conditions. The scale values are 1 (poor), 2 (marginal), 3 (adequate), 4 (good), and 5 (excellent).

The National Transit Asset Management System Final Rule (49 U.S.C. 625) requires that all transit agencies that receive federal financial assistance under 49 U.S.C. Chapter 53 and own, operate, or manage capital assets used in the provision of public transportation create a TAM plan. Agencies are required to fulfill this requirement through an individual or group plan. The TAM rule provides two tiers of requirements for transit agencies based on size and operating characteristics:

- A Tier I agency operates rail, or has 101 vehicles or more all fixed route modes, or has 101 vehicles or more in one non-fixed route mode.
- A Tier II agency is a subrecipient of FTA 5311 funds, or is an American Indian Tribe, or has 100
 or fewer vehicles across all fixed route modes or has 100 vehicles or less in 1 non-fixed route
 mode.

The Department of Rail and Public Transportation (DRPT) is the sponsor for the Statewide Tier II Group Plan. The Central Virginia Transportation Planning Organization programs federal transportation funds for Greater Lynchburg Transit Company (GLTC). GLTC is a Tier II agency participating in the DRPT-sponsored group TAM Plan. The MPO has integrated the goals, measures, and targets described in the Federal Fiscal Year 2022-2025 Virginia Group Tier II Transit Asset Management Plan into the MPO's planning and programming process. Performance targets for the Tier II Group TAM Plan are included in the table below.

TAM Targets for Rolling Stock and Facilities: Percentage of Revenue Vehicles that have not met or exceeded their ULB by Asset Type

Asset Category - Performance Measure	Asset Class	FFY2022
Revenue Vehicles		
	AB - Articulated Bus	5%
A 9/ -f	BU - Bus	15%
Age - % of revenue vehicles within a particular asset class	CU - Cutaway	10%
that have met or exceeded their Useful Life Benchmark (ULB)	MV-Minivan	20%
, ,	BR - Over-the-Road Bus	15%
	VN - Van	20%
Equipment		
Age - % of vehicles that have met or exceeded their Useful	Non-Revenue/Service Automobile	30%
Life Benchmark (ULB)	Trucks and other Rubber Tire Vehicles	30%
Facilities		
	Administrative Facilities	10%
Condition - % of facilities with a condition rating below 3.0 on	Maintenance Facility	10%
the FTA TERM Scale	Passenger Facilities	15%
	Parking Facilities	10%

Transit Projects

	Previous Funding	FY 2024	FY 2025	FY 2026	FY 2027	Total FY 2024	-2027	
CENTRAL VI	RGINIA TRAN	SPORTATION	PLANNING ORG	ANIZATION	•			
STIP ID:	GLTC001	Title: Trolley	Replacement		Recipient: G	reater Lynchburg ⁻	Transit Co.	
FTA 5339	-	-	\$520,000	-	-	FTA 5339	\$520,000	
State	-	-	\$65,000	-	-	State	\$520,000	
Local	-	-	\$65,000	-	-	Local	\$65,000	
Year Total:	-	-	\$650,000	-	-	Total Funds:	\$650,000	
Description:	Replacement	: Revenue Vehi	cle – Large, heavy	-duty transit 35'	'-40' bus: 12 y	ears/500,000 miles	;	
STIP ID:	GLTC002	Title: ADA A	ccessible Minivans	(Microtransit)	Pociniont: G	reater Lynchburg ⁻	Transit Co	
FTA 5339	GLICOUZ	Title, ADA A	\$180,000	(wheretransit)	Recipient. G	FTA 5339	\$180,000	
State			\$180,000			State	\$180,000	
Local			\$22,500			Local	\$22,500	
Year Total:			\$225,000			Total Funds:	\$225,000	
Description:	Evnansion: R		– Small, Light-du	ty Miniyan with	ramn: 1 vears		Ψ223,000	
Description.	Expansion, it	CVCTIGE VETTICIE	Sman, Eight du	cy williwair with	ramp, + years,	100,000 1111103		
STIP ID:	GLTC003	Shelter Repl	acement		Recipient: Greater Lynchburg Transit Co.			
FTA 5339		-	\$50,400		-	FTA 5339	\$50,400	
State		-	\$6,300	-	-	State	\$6,300	
Local		-	\$6,300	-	-	Local	\$6,300	
Year Total:		-	\$63,000	-	-	Total Funds:	\$63,000	
real rotal.								
Description:	Replacement	t: Transit Infrast	ructure – Passeng	er Shelters and	Amenities			
	Replacement	t: Transit Infrast	ructure – Passeng	er Shelters and	Amenities			
Description:	Replacement		ructure – Passeng t Vehicle Replace			reater Lynchburg ⁻	Transit Co.	
						reater Lynchburg ⁻ FTA 5307	Transit Co. \$40,000	
Description:			t Vehicle Replace			, ,		
Description: STIP ID: FTA 5307			rt Vehicle Replace \$40,000			FTA 5307	\$40,000	

	Previous Funding	FY 2024	FY 2025	FY 2026	FY 2027	Total FY 2024	-2027	
STIP ID:	GLTC0005	Title: IT Hardw	are		Recipient: Greater Lynchburg Transit Co.			
FTA 5307			\$40,000			FTA 5307	\$40,000	
State			\$5,000			State	\$5,000	
Local			\$5,000			Local	\$5,000	
Year Total:			\$50,000			Total Funds:	\$50,000	
Description:	Replacement:	IT – ADP Hardw	are - Admin		•			
STIP ID:	GLTC0006	Title: IT Softwa	are Replacement		Recipient: G	Recipient: Greater Lynchburg Transit Co.		
FTA 5307			\$24,800			FTA 5307	\$24,800	
State			\$3,100			State	\$3,100	
Local			\$3,100			Local	\$3,100	
Year Total:			\$31,000			Total Funds:	\$31,000	
Description:	Replacement:	IT- Software Re	placement					

STIP ID:	GLTC0007	Title: HVAC Ha	rdware/Software Updates	Recipient: Gre	eater Lynchburg [*]	Transit Co.
FTA 5307			\$40,000		FTA 5307	\$40,000
State			\$10,000		State	\$10,000
Local			\$10,000		Local	\$10,000
Year Total:			\$50,000		Total Funds:	\$50,000
Description:	Replacement	Property & Faci	lities - Facility Equipment - N	lechanical Equipm	ent	
STIP ID:	GLTC0008	Title: Kemper	Street Bus Bay Expansion En	Recipient: Greater Lynchburg Transit Co.		
FTA 5339			\$18,000		FTA 5339	\$18,000
State			\$2,000		State	\$2,000
Local			\$2,000		Local	\$2,000
Year Total:			\$20,000		Total Funds:	\$20,000
Description:	Expansion: Pr	operty & Facilitie	es - Engineering & Design of	Customer Facility		
STIP ID:	GLTC0009	Title: 3 Replace	ement 35' Buses	Recipient: Gre	eater Lynchburg ⁻	Transit Co.
FTA 5339			\$178,400		FTA 5339	\$178,400
State			\$22,300		State	\$22,300
Local			\$22,300		Local	\$22,300
Year Total:			\$223,000)	Total Funds:	\$223,000
Description:	Replacement	Revenue Vehicle	e - Large, heavy-duty transit	35'-40' bus: 12 yea	ars/500,000 miles	

	Previous Funding	FY 2024	FY 2025	FY 2026	FY 2027	Total FY 2024-7	2027
STIP ID:	GLTC0010	Title: 3 Replac	cement 35' Buses	5	Recipient: Gr	eater Lynchburg	Transit Co.
FTA 5339				\$2,000,000		FTA 5339	\$2,000,000
State				\$250,000		State	\$250,000
Local				\$250,000		Local	\$250,000
Year Total:				2,500,000		Total Funds:	2,500,000
Description:	Replacement:	Revenue Vehic	le - Large, heavy	-duty transit 35'	-40' bus: 12 yea	ars/500,000 miles	
STIP ID:	GLTC0011	Title: Suppor	t Vehicle Replace	ements	Recipient: Gr	eater Lynchburg	Transit Co.
FTA 5339				\$108,840.00		FTA 5339	\$108,840.00
State				\$13,605		State	\$13,605
Local				\$13,605		Local	\$13,605
Year Total:				\$136,050		Total Funds:	\$136,050
Description:	Replacement:	Support Vehic	le - Van, Sedan,	Station Wagon,	SUV, Pickup Tru	ıck, etc. 4 years/1	00,000 miles

STIP ID:	GLTC0012	Title: Radio Sy	ystem Equipment	Replacement	Recipient: Gre	eater Lynchburg	Transit Co.			
FTA 5307				\$496,000		FTA 5307	\$496,000			
State				\$62,000		State	\$62,000			
Local				\$62,000		Local	\$62,000			
Year Total:				\$620,000		Total Funds:	\$620,000			
Description:	Replacement:	Vehicle Suppo	rt Equipment - Ra	dios						
STIP ID:	GLTC0013	•				Recipient: Greater Lynchburg Transit Co.				
FTA 5307				\$120,000		FTA 5307	\$120,000			
State				\$15,000		State	\$15,000			
Local				\$15,000		Local	\$15,000			
Year Total:				\$150,000		Total Funds:	\$150,000			
Description:	Replacement: Property & Facilities - Surveillance / Security Equipment - Facility									
STIP ID:	GLTC0014	Title: 3 Repla	cement BOC's		Recipient: Gre	ater Lynchburg	Transit Co.			
FTA 5307				\$288,000		FTA 5307	\$288,000			
State				\$36,000		State	\$36,000			
Local				\$36,000		Local	\$36,000			
Year Total:				\$360,000		Total Funds:	\$360,000			
Description:	Replacement:	Revenue Vehicl	e - Small, Light-d	uty Van with lif	t; 4 years/100,0	00 miles				

	Previous Funding	FY 2024	FY 2025	FY 2026	FY 2027	Total FY 2024	2027
STIP ID:	GLTC0015	Title: Replac	cement of Mai	ntainence Truck	Recipient: Gr	eater Lynchburg	Transit Co.
FTA 5307				\$60,000		FTA 5307	\$60,000
State				\$7,500		State	\$7,500
Local				\$7,500		Local	\$7,500
Year Total:				\$75,000		Total Funds:	\$75,000
Description:	Replacement years/100,00		cle - Tow or Du	mp Truck, Wrecke	er, Cleaning Vehi	icle, Fork Lift, etc	: 10
STIP ID:	GLTC0016	Title: IT Soft	tware Replacer	ments	Recipient: Gr	eater Lynchburg	Transit Co.
FTA 5339					\$48,000	FTA 5339	\$48,000
State					\$6,000	State	\$6,000
Local					\$6,000	Local	\$6,000
Year Total:					\$60,000	Total Funds:	\$60,000
Description:	Replacement	: IT - ADP Hard	ware - Operation	ons			
STIP ID:	GLTC0017	Title: IT Soft	tware Replacer	ments	Recipient: Gr	eater Lynchburg	Transit Co.
FTA 5339					\$48,000	FTA 5339	\$48,000
State					\$6,000	State	\$6,000
Local					\$6,000	Local	\$6,000
Year Total:					\$60,000	Total Funds:	\$60,000
Description:	Replacement	: IT - ADP Hard	ware - Operation	ons			
STIP ID:	GLTC0018	Title: 4 Rep	acement BOC	' S	Recipient: Gr	eater Lynchburg	Transit Co.
FTA 5339					\$384,000	FTA 5339	\$384,000
State					\$48,000	State	\$48,000
Local					\$48,000	Local	\$48,000
Year Total:					\$480,000	Total Funds:	\$480,000
Description:	Replacement	: Revenue Vehi	cle - Small, Ligh	nt-duty Van with I	ift; 4 years/100,0	000 miles	
STIP ID:	GLTC0019	Title: Suppo	ort Vehicle Rep	lacements	Recipient: Gr	eater Lynchburg	Transit Co.
FTA 5339					\$115,800	FTA 5339	\$115,800
State			7		\$14,475	State	\$14,475
Local					\$14,475	Local	\$14,475
Year Total:					\$144,750	Total Funds:	\$144,750
Description:	Replacement	: Support Vehic	cle - Van, Sedar	n, Station Wagon,	SUV, Pickup Tru	ick, etc. 4 years/1	00,000 mile

	Previous Funding	FY 2024	FY 2025	FY 2026	FY 2027	Total FY 2024-2	2027	
STIP ID:	GLTC0020	Title: Replace	ement of Stop	Signage	Recipient: Gr	Recipient: Greater Lynchburg Transit Co.		
FTA 5339					\$84,000	FTA 5339	\$84,000	
State					\$10,500	State	\$10,500	
Local					\$10,500	Local	\$10,500	
Year Total:					\$105,000	Total Funds:	\$105,000	
Description:	Replacement	:: Transit Infrast	ructure - Route	e Signage (Bus Sto	p Signs)			
STIP ID:	GLTC0021	Title: Additi	Title: Addition of Solar Lighting and elnk Displays Recipient: Greater Lynchburg Transi			Transit Co.		
FTA 5307					\$80,960	FTA 5307	\$80,960	
State					\$10,120	State	\$10,120	
Local					\$10,120	Local	\$10,120	
Year Total:					\$101,200	Total Funds:	\$101,200	
Description:	Expansion: Ti	ransit Infrastruc	ture - Other Si	gnage				
STIP ID:	GLTC0022	Title: Proper Customer Fa	•	Construction of	Recipient: Gr	eater Lynchburg	Transit Co.	
FTA 5339					\$460,000	FTA 5339	\$460,000	
State					\$57,500	State	\$57,500	
Local					\$57,500	Local	\$57,500	
Year Total:					\$575,000	Total Funds:	\$575,000	
Description:	Expansion: K	emper Street Bu	us Bay Expansio	on Construction				
STIP ID:	GLTC0023	Title: Forklift	: Replacement		Recipient: Gr	eater Lynchburg	Transit Co.	
FTA 5307					\$52,000	FTA 5307	\$52,000	
State					\$6,500	State	\$6,500	
Local					\$6,500	Local	\$6,500	
Year Total:					\$65,000	Total Funds:	\$65,000	
Description:	Replacement years/100,00		tle - Tow or Du	mp Truck, Wrecke	r, Cleaning Vehi	cle, Fork Lift, etc:	10	
STIP ID:	GLTC0024	Title: Replac	cement of Mai	ntenance Truck	Recipient: Gr	eater Lynchburg	Transit Co.	
FTA 5339					\$60,000	FTA 5339	\$60,000	
State					\$7,500	State	\$7,500	
Local					\$7,500	Local	\$7,500	
Year Total:					\$75,000	Total Funds:	\$75,000	
Description:	Replacement years/100,00	• •	cle - Tow or Du	mp Truck, Wrecke	r, Cleaning Vehi	cle, Fork Lift, etc:	10	

Previous	FY 2024	FY 2025	FY 2026	FY 2027	Total FY 2024-2027
Funding					

STIP ID:	CVACL)1	Title: Paratra	Title: Paratransit Vehicles			Recipient: Central VA Alliance for Community Living		
FTA 5310		108	108	108	108	FTA 5310	432	
State		-	-	-	-	State	-	
Local		27	27	27	27	Local	108	
Year Total:		135	135	135	135	Total Funds:	540	
Description:	years/100,00	• •	rie - Tow or Dum	p iruck, wreck	er, Cleaning Ve	hicle, Fork Lift, etc: 1	U	
	years/ 100,00	o miles						
STIP ID:	CVACL02		ting Assistance		Recipient: C	entral VA Alliance fo	or	
STIP ID: FTA 5310			ting Assistance	46	•		or 148	
		Title: Opera	3	46	Community	Living		
FTA 5310		Title: Opera	46		Community 46	FTA 5339	148	
FTA 5310 State		Title: Opera 46 37	46 37	37	Community 46 37	FTA 5339 State	148 148	

SECTION 5: Six-Year Airport Project Grant Fund

AIRPORT PROJECTS GRANT FUND Summary of Appropriations

	FY 2024	FY 2025	FY 2026	FY 2027	FY 2028
RESOURCES					
Federal Aviation Administration		\$1,350,000	\$2,250,000	\$1,350,000	\$2,700,000
Virginia Department of Aviation	1,200,000	150,000	250,000	150,000	300,000
Airport Pay-As-You-Go	300,000				
TOTAL ESTIMATED RESOURCES	\$1,500,000	\$1,500,000	\$2,500,000	\$1,500,000	\$3,000,000
PROPOSED PROJECTS					
Terminal Baggage System Upgrade	1.000.000				
Terminal HVAC System Upgrade	500,000				
Runway 4-22 MALSF	•	1,500,000			
Taxiway "B" Rehabilitation			2,500,000		
GA Terminal Apron / Taxiway "G" Rehabilitation			•	1,500,000	
North GA Development Area, Phase III					3,000,000
TOTAL PROPOSED PROJECTS	\$1,500,000	\$1,500,000	\$2,500,000	\$1,500,000	\$3,000,000



APPENDIX A: Projects by Grouping

Construction: Bridge Rehabilitation/Replacement/Reconstruction

Lynchburg MPO

Construction: Bridge Rehabilitation/Replacement/Reconstruction

	Syst	em UPC Jurisdiction / Name / Description Street(Route)	Estimate
Miscellaneous	T19026	Lynchburg District-wide 0000	\$0
		BRIDGE REHABILITATION/REPLACEMENT	
Primary	104600	Campbell County WARDS ROAD (0029)	\$17,858,150
		RTE 29 NBL - BRIDGE & APPR. OVER NS RR FED. ID. NO. (04144)	
		FROM: 0.008 MILE NORTH OF RTE 679 TO: 0.513 MILES NORTH OF RTE 679 (0.5070 MI)	
Primary	120771	Lynchburg District-wide VARIOUS (9999)	\$3,807,440
		#BF - LYNCHBURG YEAR 1 STRUCTURE RECOATING #1	
		FROM: VARIOUS TO: VARIOUS	
Urban	119384	Lynchburg CANDLERS MOUNTAIN RD (0501)	\$64,657,203
		#SMART22 #SGR21VB RTE 501 - BRDG & INTERCHANGE IMPROVEMENTS	
		FROM: MURRAY PLACE TO: US 501 NB RAMP (0.5400 MI)	
Urban	104599	Lynchburg RICHMOND HIGHWAY (0029)	\$18,000,994
		RTE 29 SBL & NBL - BR & APPR OVER NSRR FED ID 20579 & 20580	
		FROM: 0.320 MILES WEST OF NS RAILROAD TO: 0.300 MILES EAST OF NS RAILROAD (0.6200 MI)
Urban	111279	Lynchburg RICHMOND HIGHWAY (0029)	\$7,019,105
		#SGR18VB - RT 29 SBL - BRIDGE & APPR OVER NSRR (Fed 20579)	
		FROM: 0.118 MILES WEST OF NS RAILROAD TO: 0.098 MILES EAST OF NS RAILROAD (0.2140 MI)
Construction · Brid	lge Rehabil	tation/Replacement/Reconstruction Total	\$111,342,892

Construction: Rail

Construction: Rail

	Syst	em UPC Jurisdic	tion / Name / Description	Street(Route)	Estimate
Miscellaneous	T23508	Lynchburg District-wide	0000		\$0
		CN RAIL			
Urban	115031	Lynchburg	CHAPEL LANE (98	999)	\$450,000
		RAIL20 CHAPEL LANE - INST	TALL FLASHING LIGHTS & C	SATES	
		FROM: OLD FOREST RD TO	: 0.220 MILE NORTH OF OLD	D FOREST ROAD (0.2200 MI)	
Construction : Rai	l Total				\$450,000

Construction: Safety/ITS/Operational Improvements

Construction: Safety/ITS/Operational Improvements

	Systen	n UPC Jurisdiction / Name / Description Street(Route)	Estimate
nterstate	117790 9	tatewide 0081	\$382,000
	#	ITTF21 STUDY OF ADVANCED TECHNOLOGIES -I-81	
	F	ROM: various TO: various	
nterstate	118193 9	tatewide 0095	\$5,744,292
	#	195CIP CRO SSP FY23-26	
	F	ROM: I95 Various TO: I-95 Various	
nterstate	110551 9	tatewide 9999	\$307,192
	Т	RAFFIC VIDEO EXPANSION (PSAP) - STATEWIDE	
	F	ROM: Various TO: Various	
Interstate	110912	Statewide 9999	\$813,019
		Statewide Truck Parking Management System - Phase 1	
		FROM: Various TO: Various	
Interstate	111613	Statewide 9999	\$1,807,000
		STATEWIDE TRUCK PARKING MANAGEMENT SYSTEM - PHASE 2	
		FROM: Various TO: Various	
Interstate	115854	Statewide 9999	\$0
		#ITTF20 ARTERIAL OPERATIONS PROGRAM DASHBOARD	
	445050	FROM: n/a TO: n/a	04 050 000
Interstate	115856	Statewide 9999	\$1,950,000
		#ITTF20 PARKING DEMAND MANAGEMENT SYSTEM	
	440407	FROM: Various TO: Various	04 500 000
Interstate	119197	Statewide 9999	\$1,500,000
		#ITTF22 OSPREY FIBER CONNECTIONS - STATEWIDE	
l-tt-t-	440400	FROM: Various TO: Various Statewide 9999	ens 0.40
Interstate	119198		\$25,040
		#ITTF22 HIGH SPEED COMMUNICATIONS FOR SIGNALS (PHASE II)	
Interstate	110100	FROM: Various TO: Varioyus Statewide 9999	\$500,000
interstate	119199		\$500,000
		#ITTF22 STUDY FOR SMARTER LIGHTING INITIATIVE STATEWIDE	
Interstate	110222	FROM: Various TO: Various Statewide 9999	\$300,000
interstate	118332	#ITTF22 DATA-DRIVEN MGMT PROGRAM FOR PAVEMENT MARKING	\$300,000
Interestate	110270	FROM: Various TO: Various	\$0
miersiale	1193/9		\$U
Interstate	119379	Statewide 9999 #ITTF22 CONNECTED WORK ZONES PROGRAM STATEWIDE FROM: Various TO: Various	

Interstate	119401 Statewide 9999	\$250,000
	#ITTF22 PROJECT EVALUATIONS STATEWIDE	
	FROM: Various TO: Various	
Interstate	119402 Statewide 9999	\$1,030,000
	#ITTF22 INCIDENT RESPONSE OPTIMIZATION -STATEWIDE	
	FROM: Various TO: Various	
Interstate	119404 Statewide 9999	\$1,000,000
	#ITTF22 GUIDE LIGHTS FOR SPEED MANAGEMENT STATEWIDE	
	FROM: various TO: various	
Interstate	119406 Statewide 9999	\$0
	#ITTF22 AUTOMATED SPEED ENFORCEMENT PILOT STATEWIDE	
	FROM: Various TO: Various	
Interstate	121584 Statewide 9999	\$350,000
	#ITTF23 LEVERAGING CONNECTED CAR DATA FOR IMPROVED SAFETY	
	FROM: Various TO: Various	
Interstate	121853 Statewide 9999	\$3,000,000
	#ITTF23 - COOPERATIVE FREEWAY MANAGEMENT STUDY- NOVA/FRED	
	FROM: Various TO: Various	
Interstate	121654 Statewide 9999	\$1,000,000
	#ITTF23 OPERATIONALIZE TRAFFIC OPERATIONS SUPPORT CENTER	
	FROM: Various TO: Various	
Interstate	121655 Statewide 9999	\$500,000
	#ITTF23 IMPLEMENT AI-BASED INTEGRATED SECURITY PREDICTION	
	FROM: Various TO: Various	
Interstate	121666 Statewide 9999	\$500,000
	#ITTF23 ITTF PROJECT EVALUATIONS	
	FROM: Various TO: Various	
Interstate	121667 Statewide 9999	\$3,575,000
	#ITTF23 RM3P DEP Data Services	
	FROM: Various TO: Various	
Interstate	121668 Statewide 9999	\$1,000,000
	#ITTF23 REAL-TIME INFORMATION DISSEMINATION FOR CMVs	
	FROM: Various TO: Various	
Interstate	121670 Statewide 9999	\$500,000
	#ITTF23 ADVANCED ROAD WEATHER INFORMATION SYSTEMS STUDY	
	FROM: VARIOUS TO: VARIOUS	
Interstate	121712 Statewide 9999	\$650,000
	NETWORK OPERATIONS CENTER IMPLEMENTATION	
	FROM: Various TO: Various	
Interstate	121776 Statewide 9999	\$1,000,000
	HARD SHOULDER RUNNING FEASIBILITY STUDY-Technology component	
	FROM: Various TO: Various	
Interstate	121822 Statewide 9999	\$5,000,000
	#ITTF23 STATEWIDE FIBER NETWORK ENHANCEMENTS	
	FROM: Various TO: Various	

	122048	Statewide VARIOUS (9999)	\$500,000				
		#ITTF23 - RM3P EVALUATION					
		FROM: various TO: various					
Miscellaneous	T19022	Lynchburg District-wide 0000	\$0				
		CN: SAFETY/ITS/OPERATIONAL/IMPROVEMENTS					
Miscellaneous	109817	Lynchburg District-wide VARIOUS (9999)	\$526,700				
		SAFETY PRESCOPING - LYNCHBURG					
		FROM: VARIOUS TO: VARIOUS					
Miscellaneous	119408	Lynchburg District-wide 9999	\$555,000				
		#ITTF22 HIGH-WATER MONITORING SYSTEM - LYNCHBURG					
		FROM: Various TO: Various					
Miscellaneous	121643	Statewide 9999	\$1,000,000				
		#ITTF23 SMART INTERSECTIONS DEPLOYMENT SUPPORT					
		FROM: Various TO: Various					
Primary	119160	Campbell County WARDS RD (0029)	\$17,030,881				
		#SMART22 PHASE I RTE 29 - ACCESS MANAGEMENT					
		FROM: 0.08 MILE SOUTH OF RTE 738 (ENGLISH TAVERN RD) TO: RTE 1433 (RANGOON STREET	(1.4200 MI)				
Primary	119162	Campbell County WARDS RD (0029)	\$8,544,527				
		#SMART22 PHASE II RTE 29 - ACCESS MANAGEMENT					
		FROM: 0.08 MILE SOUTH OF RTE 685 (CALOHAN RD) TO: 0.08 MILE SOUTH OF RTE 738 (ENGLIS (2.4100 MI)	H TAVERN RD)				
Primary	119168	Amherst County RICHMOND HWY (0060)	\$2,236,523				
		#SMART22 RTE 60 - RECONSTRUCT MEDIAN/TURN LANES AT RTE 29 IN					
		FROM: RTE T-1102 (WASHINGTON STREET) TO: 0.24 MILE SOUTH OF RTE T-1102 (WASHINGTON (0.2400 MI)					
Primary	107063	Bedford County FOREST ROAD (0221)	\$2,550,000				
Filliary		Rt. 221 Bedford Co Pedestrian Safety Improvements					
		FROM: 0.013 Mi. W. Int. Rte.663 and Rte. 221 TO: 0.013 Mi. W. Int. Rte.221 and Rte.1425 (0.6560 MI)					
Primary	108914	FROM: 0.013 Mi. W. Int. Rte.863 and Rte. 221 TO: 0.013 Mi. W. Int. Rte.221 and Rte.1425 (0.6560 MI) Bedford County FOREST ROAD (0221)	\$6,106,144				
Primary	108914		\$6,106,144				
Primary	108914	Bedford County FOREST ROAD (0221)	\$6,106,144				
Primary		Bedford County FOREST ROAD (0221) #HB2.FY17 Route 221 Congestion and Safety Improvements					
		Bedford County FOREST ROAD (0221) #HB2.FY17 Route 221 Congestion and Safety Improvements FROM: Graves Mill Road TO: Gristmill Drive (0.4000 MI) Bedford County ROUTE 480 - LYNCHBURG-SALEM TURNPIKE (0480)					
		Bedford County FOREST ROAD (0221) #HB2.FY17 Route 221 Congestion and Safety Improvements FROM: Graves Mill Road TO: Gristmill Drive (0.4000 MI)					
Primary	119460	Bedford County FOREST ROAD (0221) #HB2.FY17 Route 221 Congestion and Safety Improvements FROM: Graves Mill Road TO: Gristmill Drive (0.4000 MI) Bedford County ROUTE 460 - LYNCHBURG-SALEM TURNPIKE (0460) #SMART22 - Blackwater Rd (668) at Rte 460 Intersection	\$6,034,137				
Primary	119460	Bedford County FOREST ROAD (0221) #HB2.FY17 Route 221 Congestion and Safety Improvements FROM: Graves Mill Road TO: Gristmill Drive (0.4000 MI) Bedford County ROUTE 460 - LYNCHBURG-SALEM TURNPIKE (0460) #SMART22 - Blackwater Rd (668) at Rte 460 Intersection FROM: Route 460 TO: Blackwater Road	\$6,034,137				
Primary	119460	Bedford County FOREST ROAD (0221) #HB2.FY17 Route 221 Congestion and Safety Improvements FROM: Graves Mill Road TO: Gristmill Drive (0.4000 MI) Bedford County ROUTE 480 - LYNCHBURG-SALEM TURNPIKE (0460) #SMART22 - Blackwater Rd (668) at Rte 460 Intersection FROM: Route 460 TO: Blackwater Road Campbell County 0460 ITTF SIGNAL COMMUNICATIONS - LYNCHBURG DISTRICT	\$6,034,137				
Primary Primary	119460 118254	Bedford County FOREST ROAD (0221) #HB2.FY17 Route 221 Congestion and Safety Improvements FROM: Graves Mill Road TO: Gristmill Drive (0.4000 MI) Bedford County ROUTE 460 - LYNCHBURG-SALEM TURNPIKE (0460) #SMART22 - Blackwater Rd (668) at Rte 460 Intersection FROM: Route 460 TO: Blackwater Road Campbell County 0460 ITTF SIGNAL COMMUNICATIONS - LYNCHBURG DISTRICT FROM: VARIOUS TO: VARIOUS	\$6,034,137 \$250,000				
Primary Primary	119460 118254	Bedford County FOREST ROAD (0221) #HB2.FY17 Route 221 Congestion and Safety Improvements FROM: Graves Mill Road TO: Gristmill Drive (0.4000 MI) Bedford County ROUTE 480 - LYNCHBURG-SALEM TURNPIKE (0480) #SMART22 - Blackwater Rd (868) at Rte 460 Intersection FROM: Route 460 TO: Blackwater Road Campbell County 0480 ITTF SIGNAL COMMUNICATIONS - LYNCHBURG DISTRICT FROM: VARIOUS TO: VARIOUS Lynchburg TIMBERLAKE ROAD (0480)	\$6,034,137 \$250,000				
Primary Primary	119460 118254	Bedford County FOREST ROAD (0221) #HB2.FY17 Route 221 Congestion and Safety Improvements FROM: Graves Mill Road TO: Gristmill Drive (0.4000 MI) Bedford County ROUTE 460 - LYNCHBURG-SALEM TURNPIKE (0460) #SMART22 - Blackwater Rd (668) at Rte 460 Intersection FROM: Route 460 TO: Blackwater Road Campbell County 0460 ITTF SIGNAL COMMUNICATIONS - LYNCHBURG DISTRICT FROM: VARIOUS TO: VARIOUS Lynchburg TIMBERLAKE ROAD (0460) #HB2.FY17 BUS 460 - RECONSTRUCT INTERSECTION AT RTE 622	\$6,034,137 \$250,000				
Primary Primary Primary	119460 118254 109555	Bedford County FOREST ROAD (0221) #HB2.FY17 Route 221 Congestion and Safety Improvements FROM: Graves Mill Road TO: Gristmill Drive (0.4000 MI) Bedford County ROUTE 480 - LYNCHBURG-SALEM TURNPIKE (0480) #SMART22 - Blackwater Rd (888) at Rte 480 Intersection FROM: Route 480 TO: Blackwater Road Campbell County 0480 ITTF SIGNAL COMMUNICATIONS - LYNCHBURG DISTRICT FROM: VARIOUS TO: VARIOUS Lynchburg TIMBERLAKE ROAD (0480) #HB2.FY17 BUS 480 - RECONSTRUCT INTERSECTION AT RTE 822 FROM: 0.087 MILE WEST OF RTE 622 TO: 0.104 MILE EAST OF RTE 622 (0.1910 MI)	\$6,034,137 \$250,000 \$4,733,297				
Primary Primary	119460 118254 109555	Bedford County FOREST ROAD (0221) #HB2.FY17 Route 221 Congestion and Safety Improvements FROM: Graves Mill Road TO: Gristmill Drive (0.4000 MI) Bedford County ROUTE 480 - LYNCHBURG-SALEM TURNPIKE (0480) #SMART22 - Blackwater Rd (868) at Rte 480 Intersection FROM: Route 480 TO: Blackwater Road Campbell County 0480 ITTF SIGNAL COMMUNICATIONS - LYNCHBURG DISTRICT FROM: VARIOUS TO: VARIOUS Lynchburg TIMBERLAKE ROAD (0480) #HB2.FY17 BUS 480 - RECONSTRUCT INTERSECTION AT RTE 822 FROM: 0.087 MILE WEST OF RTE 622 TO: 0.104 MILE EAST OF RTE 622 (0.1910 MI) Amherst County SOUTH AMHERST HIGHWAY (7029)	\$6,034,137 \$250,000 \$4,733,297				
Primary Primary Primary	119460 118254 109555	Bedford County FOREST ROAD (0221) #HB2.FY17 Route 221 Congestion and Safety Improvements FROM: Graves Mill Road TO: Gristmill Drive (0.4000 MI) Bedford County ROUTE 460 - LYNCHBURG-SALEM TURNPIKE (0460) #SMART22 - Blackwater Rd (668) at Rte 460 Intersection FROM: Route 460 TO: Blackwater Road Campbell County 0460 ITTF SIGNAL COMMUNICATIONS - LYNCHBURG DISTRICT FROM: VARIOUS TO: VARIOUS Lynchburg TIMBERLAKE ROAD (0460) #HB2.FY17 BUS 460 - RECONSTRUCT INTERSECTION AT RTE 622 FROM: 0.087 MILE WEST OF RTE 622 TO: 0.104 MILE EAST OF RTE 622 (0.1910 MI) Amherst County SOUTH AMHERST HIGHWAY (7029) BUS 29 - CONSTRUCT SIDEWALK (MADISON HEIGHTS) FROM: 0.011 MILE SOUTH OF RTE 1054 (LAKEVIEW DR) TO: 0.010 MILE NORTH OF RTE 682 (WC)	\$6,034,137 \$250,000 \$4,733,297 \$2,045,079				
Primary Primary Primary	119460 118254 109555 109586	Bedford County FOREST ROAD (0221) #HB2.FY17 Route 221 Congestion and Safety Improvements FROM: Graves Mill Road TO: Gristmill Drive (0.4000 MI) Bedford County ROUTE 480 - LYNCHBURG-SALEM TURNPIKE (0480) #SMART22 - Blackwater Rd (668) at Rte 460 Intersection FROM: Route 460 TO: Blackwater Road Campbell County 0460 ITTF SIGNAL COMMUNICATIONS - LYNCHBURG DISTRICT FROM: VARIOUS TO: VARIOUS Lynchburg TIMBERLAKE ROAD (0460) #HB2.FY17 BUS 460 - RECONSTRUCT INTERSECTION AT RTE 622 FROM: 0.087 MILE WEST OF RTE 622 TO: 0.104 MILE EAST OF RTE 622 (0.1910 MI) Amherst County SOUTH AMHERST HIGHWAY (7029) BUS 29 - CONSTRUCT SIDEWALK (MADISON HEIGHTS) FROM: 0.011 MILE SOUTH OF RTE 1054 (LAKEVIEW DR) TO: 0.010 MILE NORTH OF RTE 682 (WCRD) (1.4210 MI)	\$6,034,137 \$250,000 \$4,733,297 \$2,045,071				
Primary Primary	119460 118254 109555 109586	Bedford County FOREST ROAD (0221) #HB2.FY17 Route 221 Congestion and Safety Improvements FROM: Graves Mill Road TO: Gristmill Drive (0.4000 MI) Bedford County ROUTE 460 - LYNCHBURG-SALEM TURNPIKE (0460) #SMART22 - Blackwater Rd (668) at Rte 460 Intersection FROM: Route 460 TO: Blackwater Road Campbell County 0460 ITTF SIGNAL COMMUNICATIONS - LYNCHBURG DISTRICT FROM: VARIOUS TO: VARIOUS Lynchburg TIMBERLAKE ROAD (0460) #HB2.FY17 BUS 460 - RECONSTRUCT INTERSECTION AT RTE 622 FROM: 0.087 MILE WEST OF RTE 622 TO: 0.104 MILE EAST OF RTE 622 (0.1910 MI) Amherst County SOUTH AMHERST HIGHWAY (7029) BUS 29 - CONSTRUCT SIDEWALK (MADISON HEIGHTS) FROM: 0.011 MILE SOUTH OF RTE 1054 (LAKEVIEW DR) TO: 0.010 MILE NORTH OF RTE 682 (WC)	\$8,106,144 \$6,034,137 \$250,000 \$4,733,297 \$2,045,071 DODYS LAKE \$851,550				

Primary	119672	Lynchburg District-wide	VARIOUS (9999)	\$400.000
		HSIP20 - DISTRICTWIDE - PEDESTR	, ,	***************************************
		FROM: VARIOUS TO: VARIOUS	tian crossings	
Primary	120764	Lynchburg District-wide	VARIOUS (9999)	\$114.836
Timary	120704	PROGRAM UPC (HSIP FUNDS) - CE		\$114,000
		,	NIERLINE ROMBLES	
Primary	120709	FROM: VARIOUS TO: VARIOUS Lynchburg District-wide	VARIOUS (9999)	\$1,508,772
Filliary	120780			\$1,500,772
		PROGRAM UPC (HSIP FUNDS) - ED	GE RUMBLES PRIMARIES	
Cd	100550	FROM: VARIOUS TO: VARIOUS	MICODAL AVE BOAD (0800)	87 OFF 000
Secondary		Amherst County	WOODY'S LAKE ROAD (0682)	\$7,855,088
		#HB2.FY17 RTE 682 - RECONSTRUC		
		FROM: RTE. BUS 29 TO: 0.794 MILE	, ,	
Secondary	5542	Campbell County	LYNBROOK ROAD (0622)	\$12,284,003
		#SMART18 #SGR18VB - RT 622 - RE	CONSTRUCTION	
		FROM: 0.004 MILE EAST OF ROUTE	683 TO: 1.231 MILE EAST OF ROUTE 683 (1.2270 MI)	
Secondary	114091	Campbell County	VARIOUS (1520)	\$633,550
		HSIP19 RTE 1520 & 9070 - CONSTR	UCT SIDEWALK	
		FROM: VARIOUS TO: VARIOUS		
Urban	114064	Lynchburg	GRAVES MILL ROAD (6009)	\$520,203
		GRAVES MILL ROAD - INSTALL ADA	APTIVE SIGNAL CONTROLS	
		FROM: RTE 6073 (MCCONVILLE RD) TO: WCL LYNCHBURG (1.4900 MI)	
Urban	114062	Lynchburg	KEMPER STREET (0501)	\$673,543
		HSIP16 - BUS 501 - CONSTRUCT SI	DEWALK (KEMPER STREET)	
			29 TO: 0.346 MILE SOUTH OF BUS 29 (0.2550 MI)	
Urban	114063	Lynchburg	NATIONWIDE DRIVE (9999)	\$698.652
		HSIP21 - NATIONWIDE DRIVE - PEL		*****
) TO: CENTRA HEALTH PROPERTY (0.2700 MI)	
Urban	109554	Lynchburg	ODDFELLOWS ROAD (9999)	\$16.023.177
O.Daii	,,,,,,,,,,,,,,,,,,,,,,,,,,,,,,,,,,,,,,,	#HB2.FY17 ODDFELLOWS ROAD S	• •	\$10,020,111
			MAYFLOWER DR.) TO: BUS. 29 (LYNCHBURG EXPRES	SWAY) (0.4070 MI)
Urban	114085	Lynchburg	OLD FOREST ROAD (6044)	\$1.307.182
Orban	114003	HSIP21 - UR 6044 - PEDESTRIAN IN	• •	\$1,507,102
	440400	FROM: KINGS DRIVE TO: RR BRIDG	,	244 224 222
Urban	119163	Lynchburg	WARDS FERRY ROAD (6070)	\$11,301,008
		•	Y RD)-CONSTRUCT ROUNDABOUT RTE368	
		FROM: 0.17 MILE WEST OF RTE 36 (0.2200 MI)	8 (CVCC CAMPUS DR) TO: 0.05 MILE EAST OF RTE 368	(CVCC CAMPUS DR)
Construction : Sa	fety/ITS/One	rational Improvements Total		\$138,967,387

Construction: Transportation Enhancement/Byway/Non-Traditional

Construction: Transportation Alternatives/Byway/Non-Traditional

	System	UPC Jurisdiction / Name / Description	Street(Route)	Estimate		
Enhancement	111723 Lynchburg	BLACK WATER OF	REEK TRAIL (EN17)	\$2,000,000		
LANGHORNE ROAD TRAIL EXTENSION						
	FROM: ED P.					
onstruction : Transportation Alternatives/Byway/Non-Traditional Total \$2,000,00						

Maintenance: Preventive Maintenance and System Preservation

Maintenance: Preventive Maintenance and System Preservation

	Syste	n UPC Juriso	diction / Name / Description	Street(Route)	Estimate	
Miscellaneous	T14716	ynchburg District-wide	0000		\$109,397,318	
		TIP-MN Lynchburg: Preve	ntive MN and System Preserva	tion		
Urban	121061	ynchburg	CAMPBELL AVE ((0501)		
		SGR23LP RTE 501 (ID 86	880) RESURFACING (CAMPBE	ELL AVE)		
		ROM: 0.02 MILE SOUTH	OF WOODROW ST TO: RAMP	TO SOUTH RICHMOND HWY (0.2200 MI)		
Urban	121062	ynchburg	LYNCHBURG EX	PY (0029)		
		SGR23LP BUS 29 NBL (ID	8682) RESURFACING (LYNC	CHBURG EXPY)		
		ROM: 0.01 MILE NORTH	OF GRACE ST TO: JAMES RIV	/ER BRIDGE (0.4960 MI)		
Urban	118969	ynchburg	RTE 29 LYNCHBI	URG EXPY (0029)	\$0	
		#SGR22LP BUS 29 NBL - (ID7774) RESURFACING (LYNCHBURG EXPY)				
		FROM: 0.020 MILE SOUTH	OF CAMPBELL AVE TO: 0.12	20 MILE NORTH OF GRACE ST (1.0000 MI)		
Maintenance : Pre	eventive Mai	tenance and System Prese	rvation Total		\$109,397,318	

Maintenance: Preventative Maintenance for Bridges

Maintenance: Preventive Maintenance for Bridges

	Syst	em	UPC Jurisdicti	on / Name / Description	Street(Route)	Estimate	
Miscellaneous	T14715	Lynchburg Distri	ct-wide	0000		\$35,452,434	
		STIP-MN Lynchi	ourg: Preventiv	e MN for Bridges			
Primary	T26573	Campbell Count	у	RTE. 29 SBL & R1	TE. 460 WBL BYPASS (0029)		
		#BF - LYNCHBU	IRG YEAR 5 R	ESTORATIVE BRIDGE MN	RIGID OVERLAYS		
Primary	T26571	Campbell County	у	RTE. 29 NBL & R	TE. 460 EBL BYPASS (0029)		
		#BF - LYNCHBURG YEAR 4 RESTORATIVE BRIDGE MN RIGID OVERLAYS					
Primary	T26559	Lynchburg		CANDLERS MNT	ROAD (0128)		
		#BF - LYNCHBURG YEAR 3 RESTORATIVE BRIDGE MN (RIGID OVERLAY)					
		FROM: 0.035 MILES WEST OF NS RAILWAY TO: 0.035 MILES EAST OF NS RAILWAY (0.0700 MI)					
Primary	122452	Lynchburg Distri	ct-wide	VARIOUS (9999)			
		#BF - LYNCHBURG YEAR 2 STRUCTURE RECOATING					
		FROM: VARIOUS TO: VARIOUS					
Secondary	101043	Amherst County		SEMINOLE DRIVE	E (0681)	\$0	
		#SGR17VB - RT 681 - BRIDGE REHAB OVER WILLIAMS RUN Fed 01524					
		FROM: 0.69 MILE EAST OF RTE 29 TO: 0.71 MILE EAST OF RTE 29					
Secondary	117017	Bedford County		ELKTON FARM R	OAD (0666)	\$0	
		#SGR21VB - RTE 666 OVER ELK CREEK (STR. 2781) - TOTAL REHAB					
		FROM: 1.8 Mi. E. Int. Rte. 622 TO: 1.60M. W. Int. Rte. 221 (0.3000 MI)					
Maintenance : Pre	ventive Mai	ntenance for Brid	ges Total			\$35,452,434	

Maintenance: Traffic and Safety Operations

Maintenance: Traffic and Safety Operations

	System	UPC Jurisdicti	on / Name / Description	Street(Route)	Estimate
Miscellaneous	T14714 Lynchburg	District-wide	0000		\$7,680,990
	STIP-MN	Lynchburg: Traffic and	d Safety Operations		
Primary	121823 Lynchburg	District-wide	VARIOUS (9999)		
	HSIP DISTRICTWIDE CURVE DELINEATION INSTALL TASK #1				
	FROM: V/				
Maintenance : Tra	ffic and Safety Operati	ons Total			\$7,680,990

Lynchburg MPO Total \$405,291,021



APPENDIX B: Statement of Certification and Resolution of Adoption



METROPOLITAN TRANSPORTATION PLANNING PROCESS SELF-CERTIFICATION STATEMENT

In accordance with 23 CFR 450.336, the Virginia Department of Transportation and the Central Virginia Transportation Planning Organization for the Lynchburg urbanized area hereby certify that the transportation planning process is being conducted in accordance with all applicable requirements of:

- (1) 23 U.S.C. 134, 49 U.S.C. 5303, and 23 CFR part 450 Subpart C (Metropolitan Planning);
- (2) In nonattainment and maintenance areas, sections 174 and 176 (c) and (d) of the Clean Air Act, as amended (42 U.S.C. 7504, 7506 (c) and (d)) and 40 CFR part 93 (Conformity Determination);
- (3) Title VI of Civil Rights Act of 1964, as amended (42 U.S.C. 2000d-1), 49 CFR part 21;
- (4) 49 U.S.C. 5332 prohibiting discrimination on the basis of race, color, creed, national origin, sex, or age in employment or business opportunity;
- (5) Section 1101(b) of the FAST ACT (Pub. L. 114-357) and 49 CFR part 26 regarding the involvement of disadvantaged business enterprises in USDOT funded projects (DBE Involvement);
- (6) 23 CFR part 230, regarding the implementation of an equal employment opportunity program on Federal and Federal-aid highway construction contracts;
- (7) The provisions of the Americans with Disabilities Act of 1990 (42 U.S.C. 12101 et seq.) and 49 CFR parts 27, 37, and 38;
- (8) The Older Americans Act, as amended (42 U.S.C. 6101), prohibiting discrimination on the basis of age in programs or activities receiving Federal financial assistance;
- (9) Section 324 of Title 23, U.S.C., regarding the prohibition of discrimination based on gender; and
- (10) Section 504 of the Rehabilitation Act of 1973 (29 U.S.C. 794) and 49 CFR part 27 regarding discrimination against individuals with disabilities

Central Virginia MPO	Virginia Department of Transportation			
Cas Dulm	Signature			
Secretary, CVTPO	District Planning Manager, VDOT-Lynchburg Distric			
Title	Title			
March 20, 2023	March 20, 2023			
Date	Date			



RESOLUTION OF THE CENTRAL VIRGINIA TRANSPORTATION PLANNING ORGANIZATION TO ADOPT THE CENTRAL VIRGINIA TRANSPORTATION IMPROVEMENT PROGRAM

FISCAL YEARS 2024 - 2027

WHEREAS, the Transportation Improvement Program is required to be submitted to the Virginia Department of Transportation and the Virginia Department of Rail and Public Transportation for Inclusion in the State Transportation Improvement Program; and

WHEREAS, inclusion of transportation projects in the Transportation Improvement Program is a condition of federal participation in the funding of that project; and

WHEREAS, the Transportation Improvement Program has been prepared to initiate review by the Central Virginia Transportation Planning Organization of proposed transportation improvements for fiscal years 2024 – 2027; and

WHEREAS, the Transportation Technical Committee has reviewed this document and has recommended that the Central Virginia Transportation Planning Organization forward the Transportation Improvement Program to the Virginia Department of Transportation for inclusion in the State Transportation Improvement Program; and

WHEREAS, the Central Virginia Transportation Planning Organization executed a 30-day public comment period and held a Public Hearing ensuring the opportunity for comment.

NOW, THEREFORE BE IT RESOLVED THAT, the Central Virginia Transportation Planning Organization, in regular session, does hereby adopt the Central Virginia Transportation Improvement Program Fiscal Years 2024 – 2027.

The undersigned, **Alexander W. Brebner**, *Secretary*, certifies that the foregoing is a true and correct copy of a resolution, adopted at a legally convened meeting of the **Central Virginia Transportation Planning Organization** held on ____ May 2023.

ATTESTED BY:	

Alexander W. Brebner, *Secretary* Central Virginia Transportation Planning Organization

Frank J. Rogers, Chair
Central Virginia Transportation
Planning Organization



APPENDIX C: Performance Based Planning and Programming

The two most recent federal transportation laws, MAP-21 and FAST Act establish performance measure requirements to ensure States and Transportation planning organizations (MPOs) are investing transportation funds in projects that collectively will contribute towards the achievement of national goals. The USDOT recently published new rules for States and MPOs to collect data and establish performance targets that will support performance and outcome-based investment decisions.

The new federal performance measurement requirements focus on three main areas – safety, asset management (maintenance), and system performance. Safety measures are associated with highway fatalities and injuries as well as transit fatalities; injuries; and incidents such as derailments, collisions, and fires. Asset management measures are associated with the condition of roads and bridges while system measures are associated with congestion and reliability.

From the 23 CFR 450, Subpart B:

Prior to May 27, 2018, a State may adopt a long-range statewide transportation plan that has been developed using the SAFETEA-LU requirements or the provisions and requirements of this part. On or after May 27, 2018, FHWA/FTA may only approve a STIP update or amendment that a State has developed according to the provisions and requirements of this part, regardless of when the State developed the STIP.

On or after May 27, 2018, a State may make an administrative modification to a STIP that conforms to either the SAFETEA-LU requirements or to the provisions and requirements of this part.

Two years from the effective date of each rule establishing performance measures under 23

U.S.C. 150(c), 49 U.S.C. 5326, or 49 U.S.C. 5329, FHWA/FTA will only approve an updated or amended STIP that is based on a statewide transportation planning process that meets the performance-based planning requirements in this part and in such a rule.

On October 1, 2016 Virginia submitted to the U.S. Secretary of Transportation the required Initial State Performance Report. This report describes performance management efforts currently underway in Virginia and highlights the State's commitment to investing limited transportation funds in the best manner possible. Virginia is currently reviewing the Final Rules associated with the performance measure requirements; along with available data sources to determine the best manner in which to establish the required performance targets.

VDOT will work with DRPT, TPB, MPOs, PDCs, and other agencies to discuss the methodology, assumptions, and possible targets. Comments from all stakeholders will be considered when determining the performance measures, data sets, methodology, and targets. Statewide performance targets will be set first, in accordance with federally established compliance dates, followed by MPO establishment of performance targets.

In future years the STIP will describe, to the maximum extent possible, the anticipated effect of the STIP toward achieving the performance targets in the following program areas: National Highway Performance Program (NHPP), Highway Safety Improvement Program (HSIP), Congestion Mitigation and Air Quality Improvement Program (CMAQ), and Freight Movement, along with reference to associated state plans, (i.e. State Asset Management Plan, Strategic Highway Safety Plan (SHSP), State Freight Plan, etc.)

Additional information on performance management and performance measures may be found on FHWA's Transportation Performance Management site located here: https://www.fhwa.dot.gov/tpm/.

Safety Performance Measures

Performance Targets

In accordance with the requirements of MAP-21 and the FAST Act, Virginia has established safety performance objectives as published in <u>Virginia's 2022-2026 "Arrive Alive" Strategic Highway Safety Plan (SHSP)</u> and annual targets in the Highway Safety Improvement Program (HSIP) Annual Report. The SHSP performance measure objectives are indicated in the Table below.

Table: 2024 SHSP Safety Performance Objectives

Measure	4-Year Target
Percentage of Pavement in Good Condition (Interstate)	45%
Percentage of Pavement in Poor Condition (Interstate)	3%
Percentage of Pavement in Good Condition (Non- Interstate NHS)	25%
Percentage of Pavement in Poor Condition (Non- Interstate NHS)	5%
Percentage of Person-Miles Traveled that are Reliable (Interstate)	85%
Percentage of Person-Miles Traveled that are Reliable (Non-Interstate NHS)	88%
Truck Travel Time Reliability Index	1.64

For safety performance measures 1, 2, and 3, annual targets are developed collaboratively by the Department of Motor Vehicles (DMV) Highway Safety Office (HSO) and VDOT HSIP staff.¹ The DMV HSO includes these measures in their Highway Safety Plan submitted to the National Highway Traffic Safety Administration (NHTSA) every June.

The Commonwealth Transportation Board approves all five annual targets and VDOT includes these in the HSIP Annual Report submitted to FHWA every August. Within 180 days of VDOT's annual report submission to FHWA, MPOs must indicate their support of the state targets or submit their unique

regional targets for one or more of the safety measures.

Connection to Other Performance Based Planning Documents

The federally required SHSP, a five-year multi-agency comprehensive plan focused on reducing fatalities and serious injuries on all public roads, serves as the coordinating document for other plans and programs that involve traffic safety. This coordination involves the long-range statewide transportation plan (LRSTP), the metropolitan transportation plans (MTP), and three plans that implement parts of the SHSP – the Highway Safety Plan (HSP), the HSIP, and the Commercial Vehicle Safety Plan (CVSP). This integration is important for improving overall safety coordination amongst various partners and leads to more comprehensive transportation safety planning. MTPs are similar to the LRSTP however a MTP covers a specific metropolitan planning area. MTPs include goals and objectives for their respective areas/regions and identify strategies for advancing long-term transportation investments in a specific region. The HSP is an annual plan to address highway user behaviors that will improve safety through education and enforcement campaigns. The HSP and associated NHTSA grants are administered through the Highway Safety Office at the DMV. Furthermore, each year Virginia State Police (VSP) submits a Commercial Vehicles Safety Plan (CVSP) to Federal Motor Carrier Safety Administration as a requirement of obtaining related enforcement grants.

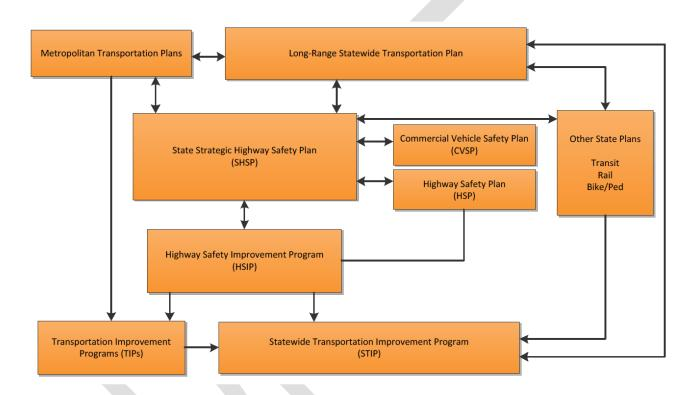
<u>VTrans</u>, the state's long-range multimodal plan, provides the overarching vision and goals for transportation in the Commonwealth. The long-range plan provides a vision for Virginia's future transportation system and defines goals, objectives, and guiding principles to achieve the vision. It also provides direction to state and regional transportation agencies on strategies and policies to be incorporated into their plans and programs.

VTrans details several guiding principles, listed below:

- GP 1: Optimize Return on Investments Implement the right solution at the right price, striving to meet current needs while advancing long-term prosperity and livability.
- GP 2: Ensure Safety, Security, and Resiliency Provide a transportation system that is safe for all users, responds immediately to short-term shocks such as weather events or security emergencies, and adapts effectively to long-term stressors such as sea level rise.
- GP 3: Efficiently Deliver Programs Deliver high-quality projects and programs in a cost-effective and timely manner.
- GP 4: Consider Operational Improvements and Demand Management First Maximize capacity of the transportation network through increased use of technology and operational improvements as well as managing demand for the system before investing in major capacity expansions.
- GP 5: Ensure Transparency and Accountability, and Promote Performance Management Work openly with partners and engage stakeholders in project development and implementation. Establish performance targets that consider the needs of all communities, measure progress towards targets. Adjust programs and policies as necessary to achieve the established targets.

- GP6: Improve Coordination Between Transportation and Land Use Encourage local governments to plan and manage transportation-efficient land development by providing incentives, technical support, and collaborative initiatives.
- GP 7: Ensure Efficient Intermodal Connections Provide seamless connections between modes of transportation to harness synergies.

The relationship between the various plans and programs is shown here:



Projects in the STIP are directly linked to the safety objectives outlined in the SHSP through the strategies and actions that are priorities in Virginia.

Funding for Safety Projects

Safety targeted improvements are implemented through HSIP projects. Each year Virginia is allocated ~\$55 Million for HSIP and \$5 Million for Railway Grade Crossing improvements. Virginia is also subject to a Penalty Transfer provision, Section 154 "Open Container", such that 2.5% of NHPP funds are reserved for either NHTSA Alcohol-Impaired Driving or HSIP projects. The State determines what proportion goes to each program. Of the HSIP funds, about 10 percent is set aside for non-motorized safety projects and 20 percent of the remainder for improvements on locally-maintained roadways.

How do Safety Projects get selected for Inclusion in the STIP? The HSIP project planning and delivery follows these steps:

Each year highway segment and intersection locations that have the highest potential for safety improvement are identified based on the previous five years of traffic crash and volume data. These above average crash locations are provided to the VDOT Districts to determine appropriate locations and countermeasures for HSIP funding. The potential for vehicle-train crashes at each at-grade railroad crossing is also distributed.

HSIP project proposals are submitted through the SMART Portal for the appropriate safety program.

VDOT and locality submitted HSIP proposals are reviewed and prioritized based on the number of targeted crashes and the benefit to cost ratio or the potential risk reduction for non-motorized and rail highway grade crossing improvements.

In recent years, programmed priority HSIP projects have shifted from being higher cost spot intersection and segment improvements to lower cost systemic improvements that target specific crash types and/or roadway characteristics that are factors in crashes across the network.

Examples of systemic improvements include traffic signal devices and timing at intersections and curve signing, higher friction surfaces and rumble strips on segments.

Safety improvements are also included within projects funded with non-HSIP funds. The SMART SCALE scoring and prioritization process for inclusion of projects in the SYIP, considers safety benefits from improvements addressing travel of all modes. Many of the large SMART SCALE projects, upon completion, will have distinct impacts on safety performance in the Commonwealth. In addition, projects funded through other state and federal sources in the SYIP, such as the Transportation Alternatives Program, including Safe Routes to School grants, Revenue Sharing, and even some CMAQ and maintenance projects, will also have crash reduction benefits that contribute to improved safety performance.

Thus, the funding to meet Virginia's safety objectives and targets is allocated to projects in the CTB approved SYIP, and is consistent with VTrans. Since the SYIP is the foundation for the STIP, the program of projects in the STIP demonstrates support to achieve Virginia's safety performance objectives and targets and is consistent with Virginia's SHSP and the HSIP.

Transit Asset Management

The two most recent federal transportation laws, MAP-21 and FAST Act, establish performance measure requirements to ensure states and Transportation planning organizations (MPOs) are investing transportation funds in projects that collectively will contribute towards the achievement of national goals. The USDOT recently published new rules for states and MPOs to collect data and establish performance targets that will support performance and outcome-based investment decisions.

The new federal performance measurement requirement for transit agencies focuses on one area: transit asset management (TAM). The measures look specifically at the percentage of revenue vehicles that have exceeded their Useful Life Benchmark (ULB), the percentage of non-revenue and service vehicles that have exceeded their ULB, and percentage of facilities with a condition below 3.0 on the

Federal Transit Administrator's TERM Scale. All transit agencies receiving grants from the FTA are required to complete a TAM plan. The FTA has established two tiers of agencies based on size parameters.

A Tier I agency operates rail, OR has 101 vehicles or more all fixed route modes, OR has 101 vehicles or more in one non-fixed route mode.

A Tier II agency is a subrecipient of FTA 5311 funds, OR is an American Indian Tribe, OR has 100 or less vehicles across all fixed route modes, OR has 100 vehicles or less in one non- fixed route mode.

The Department of Rail and Public Transportation (DRPT) has opted to sponsor a group TAM plan for Tier II providers. Tier I providers are not eligible for group plans.

For further details, refer to the plan of the Greater Lynchburg Transit Company.

For Tier II providers under the DRPT Group Plan, any Transportation Improvement Program (TIP) document or Metropolitan Transportation Plan (MTP) adopted after October 1, 2018 will be in compliance with the TAM Plans developed by DRPT and adopted by the Tier II transit providers within the MPO as well as the regional performance measures adopted by the MPO as a whole. The performance measurements and the targets can be found in the DRPT *Group Transit Asset Management Plan*.

The Central Virginia Transportation Planning Organization's planning process will integrate, either directly or by reference, the goals, objectives, performance measures, and targets described in the applicable Tier I and Tier II group plan.

Pavement and Bridge Performance Measures

Performance Targets

In accordance with the requirements of MAP-21 and the FAST Act, Virginia has established pavement and bridge condition performance targets. Each year, the Commonwealth submits a letter to FHWA to satisfies the federal requirement that State DOTs submit a Baseline Performance Period Report to FHWA by October 1st of the first year in a performance period. Performance measures for pavement condition are required for the National Highway System (NHS), while bridge condition requirements relate to structures identified as part of the National Bridge Inventory on the NHS. The pavement condition measures and established performance targets for the 2024 performance are indicated in the table below.

Pavement Condition Measures and Performance Targets

Percentage of Deck Area of Bridges in Good Condition (NBI on NHS)	25.1%
Percentage of Deck Area of Bridges in Poor Condition (NBI on NHS)	3.6%

Background/History

Virginia's history of monitoring asset conditions and utilizing performance information to determine investment strategies based on available funding levels spans over 10 years for pavements and bridges.

VDOT maintains a comprehensive inventory of all pavement and bridges on the state-maintained network. This inventory, which includes location, maintenance responsibility, ownership, and current condition or inspection information, serves as the foundation for life cycle planning, performance forecasting, maintenance and rehabilitation needs estimation, as well as prioritization of work to maximize asset life given available funding. Condition information is also important for communicating with external stakeholders, including the general public.

VDOT's commitment to responsible Transportation Asset Management (TAM) practice is demonstrated through VDOT's annual condition data collection programs and its establishment and publication of network level pavement and bridge performance goals. VDOT's current condition measures and performance goals have been in place for many years and are fully integrated into VDOT's budgeting process and investment strategies.

The federal pavement and bridge performance measures apply to a limited portion of the network for which VDOT is responsible (less than 15% of all lane miles and 18% of the bridge inventory).

Connection to Other Performance Based Planning Documents

VTrans, the Commonwealth's long range multimodal plan, specifically details goals and objectives related to performance management of pavement and bridges.

In particular, "Goal D"—Proactive System Management: Maintain the transportation system in good condition and leverage technology to optimize existing and new infrastructure, and its corresponding objectives are most relevant. Those objectives are:

- 1) Improve the condition of all bridges based on deck area
- 2) Increase the lane miles of pavement in good or fair condition
- 3) Increase percent of transit vehicles and facilities in good or fair condition

Other VTrans related goals can be found at vtrans.org.

Virginia's federally required Transportation Asset Management Plan (TAMP) presents pavement and bridge inventory and conditions, along with the Commonwealth's performance objectives, measures, and associated risks as they relate to the federal requirements. Asset funding, investment strategies, forecasts, goals, and gaps are also included. The TAMP is specific to the NHS and provides the Commonwealth's Transportation Asset Management (TAM) processes and methodology to meet federal requirements. Pavement and bridge projects included in the STIP are consistent with Virginia's reported TAM processes and methodology.

The program of projects in the STIP are directly linked to the pavement and bridge objectives outlined in VTrans and the TAM through the strategies and actions that are priorities in Virginia.

Funding for Pavement and Bridge Projects

There are two key funding sources for pavement and bridge projects, the Highway Maintenance and Operations Fund (HMOF) and State of Good Repair (SGR) program funds. The pavement and bridge funding is used for differing projects from routine maintenance to reconstructive work. Funds are allocated to pavement and bridge projects based on an annual needs assessment process supported by a data-driven prioritization and selection process. The prioritization process is the same for the

various funding sources; however, the <u>State of Good Repair</u> program funds are designated for deteriorated pavements and structurally deficient bridges.

The SGR program requires funds be distributed proportionality between VDOT and localities, based on assessed needs. More details, including the requirements for pavements and bridges, and the SGR prioritization process methodology, can be found at: State of Good Repair and Local Assistance Funding Programs.

VDOT has developed a robust asset management program, placing maintenance of the transportation network at the forefront of VDOT's investment decisions. This commitment to responsible asset management practice is demonstrated through VDOT's annual collection of condition data on pavements and bridges along with its establishment and publication of network-level pavement and bridge performance targets. For more than a decade, VDOT has monitored pavement and bridge conditions using performance information (measures and targets) to determine investment strategies based on available funding levels.

In the annual needs assessment process, VDOT assesses 100% of the pavement network on Virginia's Interstate and Primary systems and approximately 20% of the Secondary system. In 2016, VDOT assessed 100% of the Secondary pavement network to create a condition baseline. The pavement condition data is compiled, analyzed and reviewed to report the optimized needs at a roadway system and district level. VDOT's pavement program selects resurfacing projects, in relation to needs, and optimizes the timing of projects through a data-driven pavement management system.

For bridges, VDOT follows national standards in performing safety inspections and determining general condition of the structures. Condition assessments are performed by certified safety inspection personnel. The inspection program requires a qualified inspector to complete a "hands-on" review of the structure or bridge during each inspection. By federal regulation, VDOT is required to conduct detailed inspections of NBI structures at intervals not to exceed 24 months. VDOT uses BrM software to store bridge condition and inventory data for each structure and to program, schedule, and track bridge and structure inspections. The data collected during inspections allows VDOT to use a proactive approach to maintenance.

Preventive maintenance and timely intervention repairs are performed to avoid and slow deterioration that leads to greater rehabilitation or replacement cost. Virginia's bridge maintenance program is large and complex, so in order to direct its efforts more easily, performance targets have been developed.

VDOT uses a prioritization process when determining funding for the pavement and bridge programs and prioritizes work ranging from preventative maintenance to replacement. The prioritization processes take into account similar factors such as condition, cost effectiveness, maintenance history, and traffic volumes. While the systematic prioritization processes are a guide to assist in funding projects, districts direct the work performed as the local experts.

How do Pavement and Bridge Projects get selected for Inclusion in the STIP? As noted above, the funding to meet Virginia's pavement and bridge objectives and targets is allocated to projects in the CTB-approved SYIP and is consistent with VTrans. Each spring, the public is invited to comment on projects included in the draft SYIP prior to CTB approval. Since the SYIP is the

foundation for the STIP, the program of projects in the STIP demonstrates support to achieve Virginia's pavement and bridge performance objectives and targets and is consistent with Virginia's TAMP.

Highway System Performance

Performance Targets

In accordance with the requirements of MAP-21 and the FAST Act, Virginia has established performance targets for three reliability performance measures to assess the Highway System Performance. All three measures are included in Virginia's Baseline Performance Period Report for 2018-2021 which was submitted to FHWA in October 2018. This report satisfies the federal requirement that State DOTs submit a Baseline Performance Period Report to FHWA by October 1st of the first year in a performance period and establishes baseline performance as of December 31, 2017.

Performance of the NHS is measured by the level of travel time reliability. The travel time reliability performance measures and performance targets for FY 2024 performance are indicated in Table 1 below.

National Highway System Travel Time Reliability Performance Measures and Targets

Percentage of Person-Miles Traveled that are Reliable (Interstate)	85%
Percentage of Person-Miles Traveled that are Reliable (Non-Interstate NHS)	88%

The assessment for freight reliability is based on the truck travel time reliability index. The truck travel time reliability performance measure and performance targets for FY 2024 performance period are indicated in Table 2 below.

Freight Reliability Performance Measure and Targets

Truck Travel Time Reliability	Indov		1 64
Truck Travel Tille Kellability	illuex		1.04

The Commonwealth Transportation Board (CTB) approves the performance measures and targets developed for Virginia's surface transportation network. Such targets, including those for Highway System Performance, are linked to the goals and objectives in Virginia's long-range transportation plan, or VTrans.

Connection to Other Performance Based Planning Documents

VTrans, the state's long-range multimodal plan, provides the overarching vision and goals for transportation in the Commonwealth. The long-range plan provides a vision for Virginia's future transportation system and defines goals, objectives, and guiding principles to achieve the vision. It also provides direction to state and regional transportation agencies on strategies and policies to be incorporated into their plans and programs. The most recent approved long range multimodal plan is VTrans.

VTrans identifies the most critical transportation needs in Virginia to ensure the overarching transportation goals in the long-range plan are achieved. The screening process was informed by a data-driven approach that considers highway system performance measures and targets in addition to other performance indicators.

Performance management, as it relates to the reliability of the NHS and freight, is included in the VTrans, Guiding Principles as noted below:

Guiding Principle 4: Consider Operational Improvements and Demand Management First
Maximize capacity of the transportation network through increased use of technology and
operational improvements as well as managing demand for the system before investing in
major capacity expansions.

Additionally, the Virginia Freight Element (VFE), a component of VTrans, discusses freight system trends, needs, and issues. The VFE also includes freight policies, strategies, and performance measures that guide Virginia's freight-related investment decisions.

Projects included in the STIP are directly linked to the Highway System Performance objectives outlined in VTrans and associated needs analysis, and the VFE through the strategies and actions that are priorities in Virginia.

Funding for Highway System Performance Projects

SMART SCALE, Virginia's data-driven prioritization process for funding transportation projects, considers the potential of a project to improve reliability. In order to be considered for SMART SCALE, a project must first meet a need identified in VTrans, thus strengthening the connection between the planning and programming processes. Congestion mitigation, safety, accessibility, economic development, environment, and land use are the factors used to score SMART SCALE projects. Freight considerations are included in the economic development factor.

The FAST Act established a National Highway Freight Program, including a freight-specific funding program to highlight the focus on freight transportation needs. Projects eligible for National Highway Freight Program (NHFP) funding must contribute to the efficient movement of freight on the National Highway Freight Network (NHFN) and be included in the VFE. VDOT uses NHFP funding to construct freight beneficial projects identified through the SMART SCALE process.

SMART SCALE screening and scoring results, along with public feedback and CTB guidance, are used to develop the SYIP.

Other projects selected for funding are subject to program specific prioritization processes approved by the CTB. All funding (federal, state, and other sources) for transportation projects are allocated to projects in the CTB approved SYIP.

How do Highway System Performance Projects Get Selected for Inclusion in the STIP? As noted above, the funding for all transportation projects, including funding for projects to meet Virginia's NHS system performance and freight movement targets is allocated to projects in the CTB approved SYIP, and is consistent with VTrans and the VFE. Since the SYIP is the foundation of the STIP, the program of projects in the STIP demonstrates support to achieve Virginia's NHS and Freight Reliability performance objectives and targets.