

Central Virginia Transportation
Planning Organization

Central Virginia Transportation Improvement Program Fiscal Years 2021-2024

Prepared by the Central Virginia Planning District Commission for the Central Virginia
Transportation Planning Organization with cooperative assistance from the Virginia Department of
Transportation, the Virginia Department of Rail & Public Transportation, the Lynchburg Regional
Airport, the Greater Lynchburg Transit Company, the City of Lynchburg, the Counties of Amherst,
Bedford and Campbell, and the Town of Amherst through their participation on the Transportation
Technical Committee.

This document was funded in part by the Federal Highway Administration, the Federal Transit Administration, the Virginia Department of Transportation and the Virginia Department of Rail and Public Transportation.

Revision History:

Adopted: June 18, 2020

• **Amended:** April 15, 2021

Adjusted: December 16, 2020; January 13, 2021; March 30, 2021

Edited: n/a

Table of Contents

SECTION 1: Narrative	4
Introduction	4
What is the Central Virginia Transportation Planning Organiz	zation?4
Purpose and Powers	5
Central Virginia TPO Urbanized Area	6
CVTPO Staff	7
The Central Virginia Planning District Commission	7
Regional Consensus	8
Project Chart Summary	9
Primary, Secondary, and Urban Category Project Chart	9
Project Group Listings Chart	10
Grouped Projects Chart Shown in Appendix A	10
Glossary of Terms Used in Project Charts	11
SECTION 2: Financial Plan	14
Introduction	14
Funding Sources	14
Financial Assumptions	16
Table 1: Highway Projects	16
SECTION 3: Highway Transportation Improvement Prog	ram17
Interstate Projects	17
Primary Projects	17
Secondary Projects	18
Urban Projects	19
Project Groupings	21
SECTION 4: Public Transportation & Transportation Demar	nd Management (TDM) Projects23
Public Transportation Agency Safety Plan Targets	26

SECTION 5: Six-Year Airport Project Grant Fund	27
APPENDIX A: Projects by Grouping	28
Construction: Bridge Rehabilitation/Replacement/Reconstruction	28
Construction: Rail	28
Construction: Safety/ITS/Operational Improvements	29
Construction: Transportation Enhancement/Byway/Non-Traditional	31
Maintenance: Preventive Maintenance and System Preservation	32
Maintenance: Preventative Maintenance for Bridges	32
Maintenance: Traffic and Safety Operations	32
APPENDIX B: Statement of Certification and Resolution of Adoption	33
APPENDIX C: Performance Based Planning and Programming	35
Safety Performance Measures	36
Performance Targets	36
Connection to Other Performance Based Planning Documents	36
Funding for Safety Projects	39
How do Safety Projects get selected for Inclusion in the STIP?	39
Transit Asset Management	41
Pavement and Bridge Performance Measures	41
Performance Targets	41
Background/History	43
Connection to Other Performance Based Planning Documents	43
Funding for Pavement and Bridge Projects	44
How do Pavement and Bridge Projects get selected for Inclusion in the STIP?	45
Highway System Performance	46
Performance Targets	46
Connection to Other Performance Based Planning Documents	46
Funding for Highway System Performance Projects	47
How do Highway System Performance Projects Get Selected for Inclusion in the ST	TP?48

SECTION 1: Narrative

Introduction

The Central Virginia Transportation Improvement Program (CVTIP) is the Central Virginia Transportation Organization's (CVTPO) mechanism for allocating its limited transportation resources among the various needs of the area. It is a four—year program that addresses the immediate funding needs for transportation systems management (TSM) and operations. It also addresses the immediate funding needs for the transportation projects drawn from the Virginia Department of Transportation's Six-Year Improvement Program, public transit agencies, Lynchburg Regional Airport's Capital Improvement Plans and the Central Virginia Long Range Transportation Plan.

The CVTIP FY2021-2024 begins on October 1, 2020 and is applicable until September 30, 2024. Section 3 is made up of the current projects, projects from the CVTIP FY 2018-2021 that have not yet been closed out, and new projects for which VDOT expects to receive funding. Section 4 includes public transit agencies that will receive federal obligations in the coming four-year period. Section 5 gives an overview of airport facilities that are receiving federal obligations in the coming four-year period.

Required by federal law, the Long-Range Transportation Plan (LRTP) is the document that directs transportation decisions over a minimum 20-year horizon. The CVTIP 2021-2024 represents the programmed implementation of selected recommendations from the CVTPO's most recently adopted Long-Range Transportation Plan. The projects listed in the CVTIP FY2021-2024 encompass bridge rehabilitation and replacement, roadway widening, computerized signal systems, roadway construction, intersection improvements and public transit capital and operating expenditures, and airport expenditures. Through the projects listed in the CVTIP FY2021-2024, the CVTPO member jurisdictions and the state and federal transportation agencies hope to create a more effective transportation system to serve the Central Virginia urbanized area.

What is the Central Virginia Transportation Planning Organization?

The Central Virginia Transportation Planning Organization (CVTPO) is the forum for cooperative transportation decision-making among the City of Lynchburg and sections of Bedford County, Campbell County, and Amherst County along with state and federal transportation officials.

The CVTPO considers:

Long-range regional projects and combines public input, technical data, and agency collaboration to develop forward-thinking solutions.

Carrying out a continuing, cooperative and comprehensive transportation planning and programming process (3-C Process).

Transportation planning activities of the various transportation-related agencies that have both a direct and indirect impact on the Long-Range Plan and Transportation Improvement Program.

Originally known as the Central Virginia Transportation Planning Council and subsequently as the Central Virginia Metropolitan Planning Organization, the TPO was established pursuant to a cooperative agreement executed on September 13, 1979 (as amended or updated), by the City of Lynchburg and the Counties of Amherst, Bedford and Campbell, as authorized under Title 33.2, Subtitle IV, Chapter 32 of the Code of the Commonwealth of Virginia. On November 27, 1979, the organization was designated by the Governor of the Commonwealth of Virginia as the Metropolitan Planning Organization (MPO) for the Greater Lynchburg Area Transportation Study, also known as the Central Virginia TPO Urbanized Area (hereinafter also referred to as the "urbanized area" or "study area").

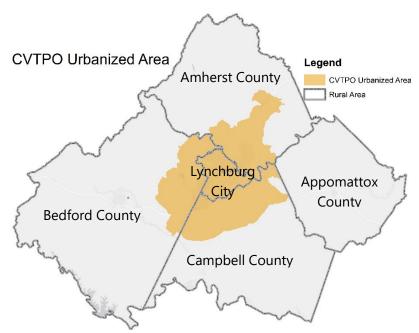
Purpose and Powers

The TPO is the policy decision-making body for the purpose of carrying out the continuing, cooperative, comprehensive (3-C) transportation planning and programming process as defined in the United States Code Title 23, Section 134 and Title 49 Section 1607; and in accordance with the constitution and statutes of the Commonwealth of Virginia, particularly Title 33, Chapter 32 of the Code of Virginia. In carrying out its responsibilities, the TPO:

- Establishes policy for the continuing, comprehensive and cooperative (3-C) transportation planning process
- Develops the long-range transportation plan (LRTP) for the study area known as the Central Virginia TPO Urbanized Area
- Reviews the LRTP for the study area on an annual basis
- Updates the LRTP no less frequently than every five years
- Recommends action by other appropriate agencies
- Coordinates and conducts transportation planning and conceptual design studies with local governments, transit providers, and state/federal agencies
- Revises the Central Virginia TPO Urbanized Area
- Develops, in coordination with local governments and the state/federal partners, socioeconomic data for the regional traffic model
- Reviews systems and proposals required by federal and state agencies
- Develops and approves the annual planning and programming documents as described in the U.S. Department of Transportation regulations, as amended
- Performs other studies, reviews, evaluations, and tasks that may be required

Central Virginia TPO Urbanized Area

The CVTPO TIP must include all federally funded or regionally significant transportation projects that are located within the CVTPO Urbanized Area. The urbanized area must encompass the existing urbanized area as defined by the United States Census, as well as the adjacent areas anticipated to be included in the defined urbanized area boundaries in the next twenty years. For the CVTPO, this area includes all the City of Lynchburg, Town of Amherst, and portions of Amherst, Bedford, and Campbell Counties (see map below).



CVTPO Staff

The CVTPO is staffed by the Central Virginia Planning District Commission (PDC #11) which was formed in 1969 and covers the City of Lynchburg and the Counties of Amherst, Appomattox, Bedford, and Campbell.

The Central Virginia Planning District Commission

The Central Virginia Planning District Commission (CVPDC) is established under section 15.2-4200 of the Code of Virginia as one of 21 planning districts which serve the local governments of the Commonwealth. The CVPDC works to provide services for member localities and identify and develop opportunities for coordination among the region's local governments. Additionally, the CVPDC encourages and facilitates collaboration among local governments in addressing challenges and opportunities of greater-than-local significance. Areas where the CVPDC is active in the region include: Consolidated Services, Regional Initiatives, Community Development, and Transportation.

The purpose of planning district commissions, as set out in the Code of Virginia, Section 15.2-4207, is

"...to encourage and facilitate local government cooperation and state-local cooperation in addressing, on a regional basis, problems of greater than local significance. The cooperation resulting from this chapter is intended to facilitate the recognition and analysis of regional opportunities and take account of regional influences in planning and implementing public policies and services.

The planning district commission shall also promote the orderly and efficient development of the physical, social and economic elements of the district by planning, and encouraging and assisting localities to plan for the future."

Virginia's PDCs provide a variety of technical and program services to member local governments. They include grant application assistance, management services for program implementation, land use planning services and mapping. The merging of mapping and information services has created the field of geographic information systems, where PDC's often lead the way. Transportation planning is another role for PDCs, who may deal with highway development, ridesharing, airport planning, and specialized transit.

For the Commonwealth, PDCs serve as an accessible network that gives quick and complete statewide coverage. Each serves as the Affiliate State Data Center for the region. In this role they provide important information to businesses as well as citizens. PDCs are the regional contact for the Commonwealth Intergovernmental Review Process and provide input for a host of agencies and commissions.

The program work of PDCs has been meeting the needs of local and state government for the last 50 years. Within their region they may serve to build regional approaches to issues like economic development, solid waste management and legislative priorities. In other states, organizations like PDCs are known as regional councils, regional commissions, and councils of government.

One important duty of the PDC's is to create a strategic plan for their region of service. This plan is created in cooperation with local governments, businesses, citizen organizations, and other interested parties. The plan is intended to help promote the orderly and efficient development of the PDC by stating goals and objectives, strategies to meet those goals, and mechanisms for measuring progress.

Regional Consensus

The production of the CVTIP 2021-2024 is the culmination of the transportation planning process and represents a consensus among state, regional, and local officials as to projects selected for implementation. A project's inclusion in the TIP signifies regional agreement on the priority of the project and establishes eligibility for federal funding.

After the CVTIP 2021-2024 is approved by the CVTPO, it is submitted to the Virginia Department of Transportation (VDOT) for inclusion in the Statewide Transportation Improvement Program (STIP), which is then submitted to Federal Highway Administration (FHWA) and Federal Transit Administration (FTA) for approval. The inclusion of projects from the Long-Range Transportation Plan into the TIP is based on the priority listing developed in that plan (which is revised as conditions warrant) and modified by financial constraints. Once projects are listed in the CVTIP 2021-2024, they may be amended or deleted as conditions warrant.

The agencies involved in the development this program, through their participation on the Central Virginia Transportation Planning Organization and its Transportation Technical committee are:

Town of Altavista* Campbell County

Town of Brookneal* City of Lynchburg

Amherst County Greater Lynchburg Transit Company

Town of Amherst Lynchburg Regional Airport

Appomattox County* Liberty University**

Town of Appomattox*

Virginia Department of Transportation

Bedford County Virginia Department of Rail & Public

Town of Bedford*

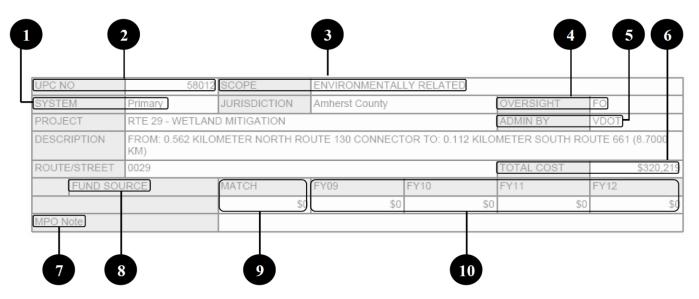
In keeping with the CVTPO's efforts to encourage public participation in the planning process, the CVTPO held a public hearing on June 18, 2020 to receive input, suggestions and comments pertaining to the CVTIP FY2021-2024.

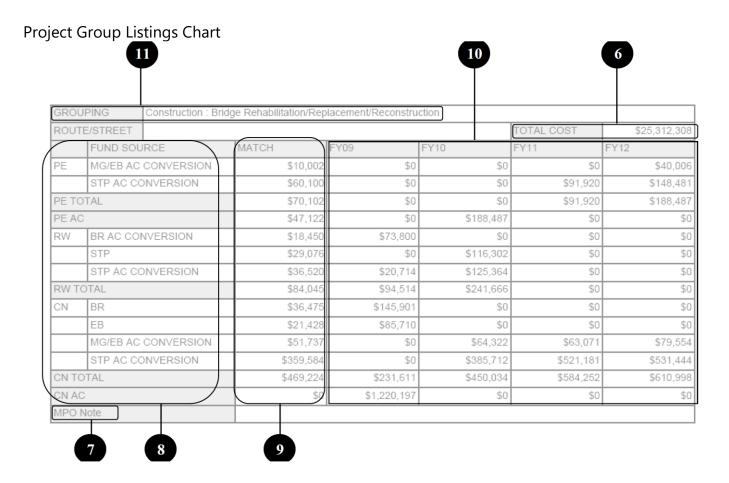
^{*} Rural member ** Non-voting member

Project Chart Summary

Each project listing in the CVTIP FY2021-2024 has an information chart. The information for the projects listed in the Primary, Secondary and Urban categories appears in the chart format shown below. Project group listing charts and the associated project detail from Appendix A is shown on the following page. These project listings are provided to the TPO by the Virginia Department of Transportation. Definitions for the numbered terms appear in the corresponding Glossary of Terms table.

Primary, Secondary, and Urban Category Project Chart





Grouped Projects Chart Shown in Appendix A



RTE 659 - RECONSTRUCTION AND BRIDGE OVER RUTLEDGE CREEK

FROM: ROUTE T-606 TO: 0.090 KM WEST NORFOLK SOUTHERN RAILWAY (1.6200 KM)

Glossary of Terms Used in Project Charts

OBJECT #	TERM	DEFINITION								
1	System	Indicates which system, program, or mode of transportation the project								
•	System	falls within: Interstate, Primary, Secondary, Urban, Rail, Transportation								
			or Miscellaneous	ilidaly, Olbali,	itali, Transportation					
2	UPC No.		oject Code. Number ass	ianad to aach	project at its					
_	OPC NO.		•	-						
3	Scono		conception and remains with the project until completion.							
4	Scope Scope	This is a brief statement regarding the nature of the project FO: Indicates Federal Oversight in the project construction contracting								
4	Federal Oversight Indicator (FO &			ie project con	istruction contracting					
	NFO)	and manage		ut in the const	westian contracting and					
	NFO)				ruction contracting and					
		_	nt issues and does not a							
			ess for transportation pr on projects must include	-	•					
		•	regardless of whether th	•						
			regardless of whether the contracting and manac		_					
5	Admin By		that is administrating th	·						
6	Project Cost		ion of all shares to the							
7	MPO/TPO Note									
8	Fund Source				xplanation for a project.					
0	runa Source		program which is the pri	-						
		AC	VA funding sources are Advance Construction	M	Urban Funds					
		AC	Funds	IVI	Orban Funus					
		AC	Breakdown of the	MG/EB	Minimum Guarantee &					
		Conversion	allocated amount of	,	Equity Bonus Funds					
			the advance							
			construction (AC)							
		BR	Bridge Replacement	NHS	National Highway					
			Funds		System Funds					
		BR-OS	Bridge off -system	PPTA	Public Private					
			Funds for Secondary Road Projects		Transportation Act of 1995					
		СМ	Congestion Mitigation	RRP	Railway-Highway					
			and Air Quality Funds	1	Crossing Funds					
		EB	Equity Bonds	RSTP	Regional Surface					
					Transportation					
				_	Program					
		EN/TA	Transportation	S	State Construction					
			Enhancement/		Funds Only					
		HES	Alternatives Funds Hazard Elimination	STP	Surface Transportation					
		HLS	Funds	316	Program Funds					
		HSIP	Highway Safety	STP/RR	Surface Transportation					
			Improvement Program	_	Program and Railroad					
			Funds		Funds					
		НМО	Highway Maintenance	STP	Surface Transportation					
			& Operating Funds	Statewide	Program Funds					
		HPD	High Priority Funds	TDM	Transportation					
					Demand Management					

		IM	Interstate Maintenance	VTA	Virginia Transportation				
			Funds		Act				
9	Match	Most federa	I fund sources require a	match of som	e sort; most often 80-				
		20 i.e. the federal government reimburses 80% of the total cost. For a full chart of match requirements, please refer to the Funding Sources							
		and Funding	<mark>, Ratios</mark> section of this d	ocument.					
10	Current and Future	The budget	for the indicated phase (of work provid	ded by the indicated				
	Obligation	funding sou	rce.						
11	Grouping		s the group in which the						
		about the groups, please refer to the TIP Format section of this							
		document.							
12	Estimate	The cost estimate reflects the current estimate for the listed phase of							
		the project.							

AGENCY	AGENCY ABBREVIATIONS							
CVTPO	Central Virginia Transportation Planning	Greater Lynchburg Transit Company						
(TPO)	Organization							
FAA	Federal Aviation Administration	MPO	Metropolitan Planning Organization					
FHWA	Federal Highway Administration	VDOT	Virginia Department of Transportation					
FTA	Federal Transit Administration	VDRPT	Virginia Department of Rail and Public					
			Transportation					

OTHER AE	OTHER ABBREVIATIONS							
CFR	Code of Federal Regulations	PE	Preliminary Engineering					
CE	Categorical Exclusion	RTE	Route					
CN	Construction	RW	Right of Way					
FAST	Fixing America's Surface Transportation	SOP	Standard Operating Procedure					
ACT	Act							
FO, NFO	Federal Oversight, No Federal	TDM	Transportation Demand Management					
	Oversight							
FY	Funding Year / Fiscal Year	TIP	Transportation Improvement Program					
HWY	Highway	ТО	Total Project Cost					
ITE	Intelligent Transportation System	TSM	Transportation System Management					
MAP-21	Moving Ahead for Progress in the 21st							
	Century Act							

Important points to remember when interpreting the data in the project listing charts:

The TIP deals with fiscal years, not calendar years. As such, the project listing charts summarize planned expenditures for October 1 to September 30. Fiscal year 2021 begins on October 1, 2020.

Expenditures for known programs that did not have specific projects identified at the time this document was developed are not shown, however, they will be amended into the program when the projects are identified.

SECTION 2: Financial Plan

Introduction

The Code of Federal Regulations (23 CFR 450.324(h)) specifies the inclusion of a financial plan in the TIP that shows how the projects or project phases identified in the TIP can reasonably be expected to be implemented, with the available public and private revenues identified. TIP projects or project phases are required to be consistent with the LRTP and must be fully funded in the TIP. To the extent that funding is available or shall be reasonably available, priority projects or project phases have been cooperatively selected for inclusion in this TIP. VDOT, DRPT, GLTC and the CVTPO have cooperatively developed financial forecasts for the TIP based on the latest official planning assumptions and estimates of revenue(s) and cost(s). The financial information is given by funding category for the projects listed and expected to be implemented during the four-year period beginning Fiscal Year 2021.

Some projects listed in the TIP may show \$0 for planned obligations. There are several reasons this may occur and include:

Project is complete and awaiting closeout

Subsequent phases beyond 4 years

Information only, funding being pursued

Project to be funded from [category] group funding

In addition to construction projects, financial projections have also been made to show revenues for maintaining and operating the region's highway and transit systems during the same 4-year period.

Funded TIP actions typically include, but are not limited to:

Transportation Studies

Ground Transportation System Improvement Projects (fixed-guide, highway, bicycle, pedestrian, commuter lots, etc.)

Public Transit Systems and Services (components of coordinated human service mobility plans)

System Maintenance (monitoring, repair and/or replacement of system facilities and support sites; snow removal; mowing; painting; rest area or weigh station sites; etc.)

System Operations (ITS-TSM applications; traffic operations such as signalization, signal coordination, ramp meters, or message signs; roadside assistance; incident management; for the urbanized TMAs, their Congestion Management Process activities; VDOT traffic management centers; bridge-tunnel management; toll road or congestion pricing management; etc.)

Funding Sources

The TIP funding summary tables summarize by year and by funding source the revenue amounts estimated and committed for fiscal year 2021 - 2024. The tables include expenditures and estimated revenues expected for each funding source and show that the program is financially constrained by

year. The financial summary tables are based on total funds available, which include annual allocations of funds including any state and local matching dollars. These revenue sources are all reasonably expected to be made available and committed to the project phase during the programmed year of the TIP. The following provides a general overview of funding programs utilized in the development of the TIP. Note: not all funding sources below are applicable in all projects and geographic areas.

HIGHWAY FUNDING PROGRAMS	
Bridge Rehabilitation and Replacements	Provides funding for bridge improvements both on and
(BR/BROS)	off the National Highway System (NHS)
Congestion Mitigation and Air Quality	Provides flexible funding for congestion reduction and air
Improvement Program (CMAQ)	quality improvement projects and programs; funding only
	available for areas not meeting federal air quality
	standards or maintenance areas
Demonstration Program (DEMO)	Provides specialized funding to demonstration, priority,
	pilot, or special interest projects
Highway Safety Improvement Program	Funds projects to reduce traffic fatalities and serious
(HSIP)	injuries on public roads; set aside for Railway Highway
	Crossings Program
National Highway Freight Program	Provides funding to improve the movement of freight on
(NHFP)	the National Highway Freight Network (NHFN)
National Highway System/National	Funds projects to construct new facilities on or improve
Highway	the condition and performance of the National Highway
Performance Program (NHS/NHPP)	System (NHS)
Regional Surface Transportation Program	Provides funding for a broad range of capacity,
	operational, and congestion mitigation related
	improvements. Allocated directly to the regional MPO.
Surface Transportation Program/Surface	Provides flexible funding for wide range of eligible
Transportation Block Grant Program	projects and programs to address state and local
(STP/STBG)	transportation needs
Transportation Alternatives	Provided for bicycle and pedestrian facilities through the
Program/Transportation Alternative Set-	Surface Transportation Block Grant. A set aside from each
Aside	state's allocation of STBG funds must be used for
(TAP/TA Set-Aside)	Transportation Alternatives activities.
Urbanized Area Formula Grants (5307)	Provides funding to public transit systems in large urban
	areas for capital, planning, job access projects, and some
	operating expenses such as ADA paratransit and preventive maintenance
Fixed Guideway Capital Investment Grants	Discretionary program for funding major transit capital
Fixed Guideway Capital Investment Grants (5309)	projects such as BRT, light rail, and streetcars
Enhanced Mobility of Seniors and	Program to assist local transit agencies, governments, and
Individuals	nonprofit groups in meeting needs of elderly and persons
with Disabilities (5310)	with disabilities
Rural Area Formula Grants (5311)	Provides funding for capital, planning and operating
	assistance to support public transportation in small urban
	and rural areas under 50,000 in population
State of Good Repair Formula Program	Provide capital assistance for maintenance, replacement,
(5337)	and rehabilitation of existing fixed guideway (e.g., rail
()	lines, bus lanes) facilities to maintain state of good repair

HIGHWAY FUNDING PROGRAMS	
Bus and Bus Facilities Formula Program	Provides funding to transit agencies and states to replace,
(5339a)	rehabilitate and purchase buses and related equipment
	and to construct bus-related facilities
Bus and Bus Facilities Discretionary Grants	Discretionary component of the program to fund the
(5339b)	same bus and bus facility improvements; includes Low or
	No Emissions Bus Program

Financial Assumptions

The TIP financial plan is required to include only committed and/or reasonably available transportation funding sources. The estimates on funding sources and costs are based on reasonable financial principles and recent information. The financial estimates for both revenues and costs are given in year of expenditure dollars and reflect growth and inflation factors. VDOT cost estimates are from the VDOT Project Cost Estimating System. For projects not administered by the state, cost estimates are developed cooperatively through the CVTPO or responsible local governments and agencies. Maintenance and construction program financial planning assumptions used for the FY21 – FY24 TIP are consistent with assumptions and distribution methodology used for the adopted Transportation Plan.

Table 1: Highway Projects

	FFY:	2021	FFY 2	2022	FFY:	2023	FFY:	2024	TO	TAL
Fund Source	Projected Obligation Authority	Planned Obligation								
Federal										
HSIP	\$50,000	\$50,000	\$65,166	\$ 65,166	\$1,019,523	\$1,019,523	\$0	\$0	\$1,134,689	\$1,134,689
NHS/NHPP	\$3,292,986	\$3,292,986	\$0	\$0	\$0	\$0	\$0	\$0	\$3,292,986	\$3,292,986
RAIL	\$0	\$0	\$0	\$0	\$0	\$0	\$450,000	\$450,000	\$450,000	\$450,000
STP/STBG	\$4,451,001	\$4,451,001	\$0	\$0	\$0	\$0	\$0	\$0	\$4,451,001	\$4,451,001
Subtotal Federal	\$7,793,987	\$7,793,987	\$65,166	\$65,166	\$1,019,523	\$1,019,523	\$450,000	\$450,000	\$9,328,676	\$9,328,676
Other										
State Match	\$721,796	\$721,796	\$7,241	\$7,241	\$113,280	\$113,280	\$50,000	\$50,000	\$892,317	\$892,317
Subtotal Other	\$721,796	\$721,796	\$7,241	\$7,241	\$113,280	\$113,280	\$50,000	\$50,000	\$892,317	\$892,317
Total	\$8,515,783	\$8,515,783	\$72,407	\$72,407	\$1,132,803	\$1,132,803	\$500,000	\$500,000	\$10,220,993	\$10,220,993
Federal - ACC (1)										
HSIP	\$0	\$0	\$104,834	\$104,834	\$143,601	\$143,601	\$0	\$0	\$248,435	\$248,435
NHFP	\$0	\$0	\$0	\$0	\$141,082	\$141,082	\$0	\$0	\$141,082	\$141,082
NHPP/E	\$0	\$0	\$0	\$0	\$0	\$0	\$495,057	\$495,057	\$495,057	\$495,057
NHS/NHPP	\$1,062,256	\$1,062,256	\$2,563,644	\$2,563,644	\$3,206,665	\$3,206,665	\$5,677,284	\$5,677,284	\$12,509,849	\$12,509,849
STP/STBG	\$0	\$0	\$1,553,094	\$1,553,094	\$3,754,073	\$3,754,073	\$1,421,886	\$1,421,886	\$6,729,053	\$6,729,053
Subtotal Federal - ACC (1)	\$1,062,256	\$1,062,256	\$4,221,572	\$4,221,572	\$7,245,421	\$7,245,421	\$7,594,227	\$7,594,227	\$20,123,476	\$20,123,476
Maintenance - Federal (4)										
STP/STBG	\$15,913,019	\$15,913,019	\$22,187,317	\$22,187,317	\$23,657,244	\$23,657,244	\$22,442,680	\$22,442,680	\$84,200,260	\$84,200,260
Subtotal Maintenance - Federal (4)	\$15,913,019	\$15,913,019	\$22,187,317	\$22,187,317	\$23,657,244	\$23,657,244	\$22,442,680	\$22,442,680	\$84,200,260	\$84,200,260

⁽¹⁾ ACC -- Advance Construction -- Funding included in Federal Category based on year of AC Conversion

⁽²⁾ CMAQ/RSTP includes funds for TRANSIT projects

⁽³⁾ Statewide and/or Multiple MPO - Federal - Funding to be obligated in Multiple MPO Regions and/or Statewide for projects as identified

⁽⁴⁾ Maintenance Projects - Funding to be obligated for maintenance projects as identified

SECTION 3: Highway Transportation Improvement Program

Interstate Projects

UPC NO	0	115852	SCOPE	Traffic Management/Engineering				
SYSTE	М	Interstate	JURISDICTION	Statewide		OVERSIGHT	NFO	
PROJE	PROJECT ITTF FY20 Micro Tra		ansit			ADMIN BY	DRPT	
DESCR	RIPTION	FROM: Various TO:	FROM: Various TO: Various					
ROUTE	STREET	9999	9999				\$500,000	
	FUND SOU	RCE	MATCH FY21 FY22			FY23	FY24	
PE AC	Federal - A	COTHER	\$0	\$500,000	\$0	\$0	\$0	

Primary Projects

MPO		Lynchburg						
UPC NO		64773	SCOPE	Safety				
SYSTEM		Primary	JURISDICTION	Lynchburg		OVERSIGHT	NFO	
PROJECT	PROJECT RTE 29/460 - ACCESS MANAG					ADMIN BY	VDOT	
DESCRIPTIO	NC	FROM: 0.163 MILE EAST INT. RTE 501 TO: 1.475 MILE EAST INT. RTE 501 (1.3110 MI)						
PROGRAM N	NOTE	Rollover project to a consistent with the		IP based on STIP A	DJ # FFY20-11 STIP	processed 4/22/20.	Project is	
ROUTE/STR	EET	T RICHMOND HIGHWAY (0460) TOTAL COST \$21,220,1					\$21,220,159	
FUNI	FUND SOURCE		MATCH	FY21	FY22	FY23	FY24	
		\$0	\$0	\$0	\$0	\$0		

Secondary Projects

UPC N	10	110390	SCOPE				
SYSTE	EM	Secondary	JURISDICTION	Amherst County		OVERSIGHT	NFO
PROJE	ECT	#HB2.FY17 RTE 68	32 - RECONSTRUCT	TION GARVEE DEB	T SERVICE	ADMIN BY	VDOT
DESC	RIPTION						
PROG	RAM NOTE	GARVEE Debt Serv	vice Interest FFY22,	\$285,095 GARVEE	09,640 GARVEE Debt Service Interest Interest FFY25-35.	t FFY23, \$266,016 G	SARVEE Debt
ROUTI	E/STREET	0682				TOTAL COST	\$2,972,574
	FUND SOU	RCE	MATCH	FY21	FY22	FY23	FY24
PE	Federal - A	CCONVERSION	\$0	\$0	\$303,254	\$285,095	\$266,016
	Federal - STP/STBG \$			\$309,640	\$0	\$0	\$0
PE TO	TAL		\$0	\$309,640	\$303,254	\$285,095	\$266,016
PE AC	Federal - A	C	\$0	\$2,283,046	\$0	\$0	\$0

Urban Projects

UPC N	0	110391	SCOPE				
SYSTE	M	Urban	JURISDICTION	Lynchburg		OVERSIGHT	NFO
PROJE	CT	#HB2.FY17 ODDFE	ELL'S RD SEG B2 RI	ECON GARVEE DE	BT SERVICE	ADMIN BY	VDOT
DESCF	RIPTION						
PROGR	RAM NOTE	GARVEE Debt Service Interest FF	vice Interest FFY22, Y24, \$1,897,402 GAI ponding CN UPC 10	\$497,319 GARVEE RVEE Debt Service	573,808 GARVEE Doubt Service Interest Interest FFY25-FFY3 ed in the Lynchburg	t FFY23, \$456,150 G 33. Total GARVEE D	SARVEE Debt ebt Service Interest
ROUTE	STREET	9999				TOTAL COST	\$5,780,970
	FUND SOU	RCE	MATCH	FY21	FY22	FY23	FY24
PE	Federal - A	C CONVERSION	\$0	\$0	\$536,505	\$497,319	\$456,150
	Federal - STP/STBG		\$0	\$573,808	\$0	\$0	\$0
PE TO	TAL		\$0	\$573,808	\$536,505	\$497,319	\$456,150
PE AC	Federal - A	C	\$0	\$3,387,375	\$0	\$0	\$0

UPC N	0	106320	SCOPE	Reconstruction w/ A	Added Capacity		
SYSTE	M	Urban	JURISDICTION	Lynchburg		OVERSIGHT	NFO
PROJE	CT	UR-6056 - D/B WID	EN FROM 2 TO 4 L	ANES (GREENVIEV	V DRIVE)	ADMIN BY	VDOT
DESCRIPTION FROM: 0.010 MI N			ORTH OF SC 1541 (HERMITAGE RD) T	O: 0.215 MI SOUTH	OF UR-6066 (LEES	VILLE RD) (0.6200
ROUTE	STREET	GREENVIEW DRIV	Œ (6056)	E (6056)			\$14,285,241
	FUND SOL	JRCE	MATCH	FY21	FY22	FY23	FY24
CN	Federal - A	C CONVERSION	\$0	\$0	\$495,561	\$513,854	\$532,876
	Federal - S	TP/STBG	\$0	\$471,643	\$0	\$0	\$0
CN TO	TAL		\$0	\$471,643	\$495,561	\$513,854	\$532,876
CN AC			\$0	\$4,609,064	\$0	\$0	\$0
Federal - AC OTHER		\$0	\$721,862	\$0	\$0	\$0	
CN AC	CN AC		\$0	\$5,330,926	\$0	\$0	\$0

UPC N	0	106537	SCOPE	Reconstruction w/ A	Added Capacity		
SYSTE	M	Urban	JURISDICTION	Lynchburg		OVERSIGHT	NFO
PROJE	CT	UR-6056 - D/B WID	EN FR 2-4 LNS (GR	REENVIEW DR) DEE	BT SERVICE	ADMIN BY	VDOT
DESCF	RIPTION	FROM: SC-1541 (H	IERMITAGE RD) TO	: 0.220Mi. S. UR-60	66 (LEESVILLE RD)	(0.4500 MI)	
GARVEE Debt Ser Service Interest FF			vice Interest FFY22,	\$192,688 GARVEE VEE Debt Service In	241,639 GARVEE D Debt Service Interes terest FFY25-FFY31	t FFY23, \$166,844 G	SARVEE Debt
ROUTE	STREET	GREENVIEW DRIV	'E (6056)			TOTAL COST	\$2,644,567
	FUND SOL	IRCE	MATCH	FY21	FY22	FY23	FY24
PE	Federal - A	C CONVERSION	\$0	\$0	\$217,774	\$192,688	\$166,844
Federal - STP/STBG		\$0	\$241,639	\$0	\$0	\$0	
PE TO	TAL		\$0	\$241,639	\$217,774	\$192,688	\$166,844
PE AC	Federal - A	С	\$0	\$1,031,853	\$0	\$0	\$0

UPC NO		105515	SCOPE	New Construction F	Roadway		
SYSTEM		Urban	JURISDICTION	Lynchburg OVERSIGHT FO			FO
PROJEC [*]	Т	RTE 29/460 - D/B II	NTERCHANGE & EX	HANGE & EXTENSION (ODD FELLOWS ROAD)			VDOT
DESCRIF	PTION	FROM: 0.48 MI. W.	OF ODD FELLOWS	ROAD TO: 0.54 MI	. E. OF ODD FELLO	WS ROAD (1.0220 I	MI)
PROGRA	AM NOTE	All funding obligated	d based on current a	llocations/estimate.	Linked with UPC 106	5533	
ROUTE/S	STREET	RICHMOND HIGHW	VAY (6029)			TOTAL COST	\$40,982,810
FUND SOURCE			MATCH	FY21	FY22	FY23	FY24
		\$0	\$0	\$0	\$0	\$0	

UPC NO)	112842	SCOPE	Safety	Safety				
SYSTE	M	Urban	JURISDICTION	Lynchburg OVERSIGHT NFO			NFO		
PROJECT ADAPTIVE SIGNAL CONTROL - RIVERMONT - FIBER INSTALLATION ADMIN BY Locally					Locally				
DESCR	CRIPTION FROM: UR 6012 TO: UR 6020 (1.0200 MI)								
PROGF	RAM NOTE	All funding obligated	d based on current al	llocations/estimate.					
ROUTE	STREET	RIVERMOUNT AVE	NUE (0501)			TOTAL COST	\$105,000		
FUND SOURCE M			MATCH	FY21	FY22	FY23	FY24		
			\$0	\$0	\$0	\$0	\$0		

MPO		Lynchburg	chburg					
UPC N	0	113116	SCOPE	Reconstruction w/ Added Capacity				
SYSTE	SYSTEM Urban		JURISDICTION	Lynchburg		OVERSIGHT	NFO	
PROJECT #SMART20 RTE 2			1/501 - INTERSECT	ION IMPROVEMEN	IT (SPLIT PAIR)	ADMIN BY	Locally	
DESCF	RIPTION	FROM: BREEZEWO	OOD DRIVE TO: RT	E 501 (DESMOND T	. DOSS MEM. EXP.)()		
PROGR	RAM NOTE	Roll-over project ad consistent with the		TIP based on FHWA	approval of STIP An	nd #FFY20-07 on 02	/12/20. Project is	
ROUTE	E/STREET	ROUTE 501 (LYNC	HBURG EXPRESS	HBURG EXPRESSWAY) (0221)			\$38,538,037	
	FUND SOU	RCE	MATCH	FY21	FY22	FY23	FY24	
RW	Other		\$763,909	\$763,909	\$0	\$0	\$0	
RW Federal - AC AC		\$0	\$2,357,062	\$0	\$0	\$0		
Federal - AC OTHER		\$0	\$7,295,410	\$0	\$0	\$0		
RW AC	;		\$0	\$9,652,472	\$0	\$0	\$0	

UPC N	0	106533	SCOPE	New Construction F	Roadway		
SYSTE	STEM Urban JURISDICTION Lynchburg		OVERSIGHT	FO			
PROJECT RTE 29/460 - INTO			HG & EXT (ODD FELLOWS RD) DEBT SERVICE			ADMIN BY	VDOT
DESCRIPTION FROM: VARIOUS TO: Various							
ROUTE	E/STREET	VARIOUS (6029)				TOTAL COST	\$47,034,618
	FUND SOU	IRCE	MATCH	FY21	FY22	FY23	FY24
PE Federal - NHS/NHPP		\$0	\$3,292,986	\$0	\$0	\$0	
PE AC	PE AC Federal - AC		\$0	\$30,549,818	\$0	\$0	\$0

Project Groupings

	GROUPING Construction : Bridge Rehabilitation/Replacement/Reconstruction							
ĺ	ROUTE	STREET	STREET TOTAL COST \$47,845,4					
		FUND SOURCE MATCH FY21 FY22					FY23	FY24
	CN	Federal - A	C CONVERSION	\$1,708,141	\$1,062,256	\$2,563,644	\$3,206,665	\$0

GROU	PING	Construction : Rail	onstruction : Rail						
ROUTE	ROUTE/STREET					TOTAL COST	\$1,950,000		
	FUND SOU	IRCE	MATCH	FY21	FY22	FY23	FY24		
PE	Federal - RAIL		\$5,556	\$0	\$0	\$0	\$50,000		
CN	Federal - RAIL		\$44,444	\$0	\$0	\$0	\$400,000		

GROU	IPING	Construction : Safe	ty/ITS/Operational In	nprovements			
ROUT	E/STREET					TOTAL COST	\$101,148,668
	FUND SOU	RCE	MATCH	FY21	FY22	FY23	FY24
PE	Federal - A	C CONVERSION	\$11,648	\$0	\$104,834	\$0	\$0
	Federal - H	SIP	\$15,000	\$50,000	\$0	\$85,000	\$0
PE TO	TAL		\$26,648	\$50,000	\$104,834	\$85,000	\$0
RW	Federal - A	C CONVERSION	\$15,956	\$0	\$0	\$143,601	\$0
	Federal - H	SIP	\$7,241	\$0	\$65,166	\$0	\$0
	Federal - S	TP/STBG	(\$2,672)	(\$10,688)	\$0	\$0	\$0
RW TO	OTAL		\$20,524	(\$10,688)	\$65,166	\$143,601	\$0
CN	Federal - HSIP		\$103,836	\$0	\$0	\$934,523	\$0
	Federal - STP/STBG		\$716,240	\$2,864,959	\$0	\$0	\$0
CN TC	CN TOTAL		\$820,076	\$2,864,959	\$0	\$934,523	\$0

GROU	PING	Construction : Trans	construction : Transportation Enhancement/Byway/Non-Traditional					
ROUTE	E/STREET					TOTAL COST	\$2,000,000	
	FUND SOU	RCE	MATCH	FY21	FY22	FY23	FY24	
			\$0	\$0	\$0	\$0	\$0	

MPO		Lynchburg	hburg					
GROUF	GROUPING Maintenance : Preventive Maintenance and System Preservation							
PROGE	OGRAM NOTE Funding identified to be obligated districtwide as projects are identified.							
ROUTE	STREET					TOTAL COST	\$60,798,374	
	FUND SOU	RCE	MATCH	FY21	FY22	FY23	FY24	
CN	Federal - ST	P/STBG	\$0	\$19,021,219	\$9,272,559	\$16,033,673	\$16,470,923	
MPO N	MPO Note FFY21-09 STIP MOD - move \$6,851,559 (STP/STBG) from FFY22 to FFY21							

GROU	PING	Maintenance : Prev	entive Maintenance	for Bridges			
PROG	RAM NOTE	Funding identified to	be obligated distric	twide as projects are	identified.		
ROUT	E/STREET					TOTAL COST	\$17,615,173
	FUND SOU	IRCE	MATCH	FY21	FY22	FY23	FY24
CN	Federal - S	TP/STBG	\$0	\$2,690,090	\$4,917,611	\$6,249,068	\$3,758,404

GROU	PING	Maintenance : Traff	ic and Safety Operat	tions			
PROGE	RAM NOTE	Funding identified to	be obligated distric	twide as projects are	identified.		
ROUTE	E/STREET					TOTAL COST	\$5,786,713
	FUND SOU	RCE	MATCH	FY21	FY22	FY23	FY24
CN	Federal - S	TP/STBG	\$0	\$1,053,269	\$1,145,588	\$1,374,503	\$2,213,353

SECTION 4: Public Transportation & Transportation Demand Management (TDM) Projects

TRANSIT COSTS (in \$1,000's)

	Previous Funding	FY 2021	FY 2022	FY 2023	FY 2024	Total FY 202	1-2024
CENTRAL VI	RGINIA TRAN	SPORTATION F	PLANNING ORG	SANIZATION		•	
STIP ID:	GLTC001	Title: Operatir	ng Assistance		Recipient: Gre	eater Lynchburg	Transit Co.
FTA 5307		2,037	2,132	2,212	2,297	FTA 5307	8,678
State		2,044	2,095	2,125	2,156	State	8,420
Local		3,041	3,268	3,469	3,680	Local	13,458
Revenues		1,367	1,389	1,411	1,438	Revenues	5,605
Year Total:		8,489	8,884	9,217	9,571	Total Funds:	36,161
Description:							ı
	1						
STIP ID:	GLTC006	Title: Replace	ment Rolling Sto	ock	Recipient: Gre	eater Lynchburg	Transit Co.
FTA 5339		714	8,207	2,059	2,594	FTA 5339	13,574
State		999	1,641	412	519	State	3,571
Local		71	410	103	130	Local	714
Year Total:		1,785	10,258	2,574	3,243	Total Funds:	17,860
Description:		•	•		•	•	
CTID ID			D. III. G I		15		
STIP ID:	GLTC010	Title: Expansion	on Rolling Stock		Recipient: Gre	eater Lynchburg	
FTA 5339		-	990	-	-	FTA 5339	990
State		-	198	-	-	State	198
Local		-	49	-	-	Local	49
Year Total:		-	1,237	-	-	Total Funds:	1,237
Description:		·	•			•	
STIP ID:	GLTC012	Title: Spare Pa	arts		Recipient: Gre	eater Lynchburg	Transit Co.
FTA 5339		120	-	-	-	FTA 5339	120
State		168	-	-	-	State	168
Local		12	-	-	-	Local	12
Year Total:		300	-	-	-	Total Funds:	300
Description:		•	•	•	•	•	•

State Local Year Total: Description:	CL01	80 - 20 100	295 - - 295	- - -	Recipient: Cer Community Li - - -	ntral VA Alliance	for 375 - 20 395
Local Year Total: Description: STIP ID: GLT FTA 5339 State Local Year Total: Description: STIP ID: CVA FTA5310 State Local	CL01	80 - 20	295 - -	-	Community Li	ntral VA Alliance iving FTA 5310 State Local	375 - 20
Local Year Total: Description: STIP ID: GLTG FTA 5339 State Local Year Total: Description: STIP ID: CVA FTA5310 State	CL01	80	295	-	Community Li	ntral VA Alliance iving FTA 5310 State	375
Local Year Total: Description: STIP ID: GLT FTA 5339 State Local Year Total: Description: STIP ID: CVA	CL01		295		Community Li	ntral VA Alliance iving FTA 5310	
Local Year Total: Description: STIP ID: GLTG FTA 5339 State Local Year Total: Description: STIP ID: CVA	CL01				Community Li	ntral VA Alliance	
Local Year Total: Description: STIP ID: GLT FTA 5339 State Local Year Total: Description:	CIO1	Fitle: Paratrans	it Vehicles		Recipiont: Cor		for
Local Year Total: Description: STIP ID: GLT FTA 5339 State Local Year Total:						runus.	
Local Year Total: Description: STIP ID: GLT FTA 5339 State Local						runus.	
Local Year Total: Description: STIP ID: GLT FTA 5339 State Local		-	-	390	180	Total Funds:	570
Local Year Total: Description: STIP ID: GLT FTA 5339		_	-	16	7	Local	23
Local Year Total: Description: STIP ID: GLT		-	-	62	29	State	91
Vear Total: Description:		-	-	312	144	FTA 5339	456
Local Year Total:	C021	Title: Purchase	Support Vehicl	es	Recipient: Gre	ater Lynchburg	Transit Co.
Local Year Total:							
Local					1	runus.	1
Local		504	-	-	-	Total Funds:	504
		20	-	-	-	Local	20
C4-4-		282	-	-	-	State	282
FTA 5339		202	-	-	-	FTA 5339	202
	C020	Title: Vehicle L	ocator System		Recipient: Gre	ater Lynchburg	Transit Co.
'							
Description:						runas:	
Year Total:		-	167	127	-	Total Funds:	294
Local		-	7	5	-	Local	12
State		-	27	20	-	State	47
FTA 5339		-	133	102	-	FTA 5339	235
STIP ID: GLT	C018	Title: Purchase	Passenger She	lters	Recipient: Gre	ater Lynchburg	Transit Co.
Description.							
Description:						Funds:	
Year Total:		-	148	-	-	Total	148
Local		-	6	-	-	Local	6
State		-	24	-	-	State	24
FTA 5339		-	118	-	-	FTA 5339	118

STIP ID:	CVACL02	Title: Operating	g Assistance		Recipient: C	entral VA Alliance	for
					Community	Living	
FTA5310		41	ı	-	-	FTA 5310	41
State		33	-	-	-	State	33
Local		8	-	-	-	Local	8
Year Total:		82	-	-	-	Total	82
						Funds:	
Description:							

STIP ID:	LFS001	Title: Paratrans	sit Vehicles	Recipient: Luth Virginia	neran Family Sei	vices of
FTA5310			55		FTA 5310	55
State					State	-
Local					Local	-
Year Total:			55		Total Funds:	55
Description:						

Public Transportation Agency Safety Plan Targets

The Department of Rail and Public Transportation (DRPT) is the sponsor for the Statewide Tier II Group PTASP (Public Transportation Agency Safety Plan). The Central Virginia Transportation Planning Organization programs federal transportation funds for the Greater Lynchburg Transit Company (GLTC). GLTC is a Tier II agency participating in the DRPT sponsored group PTASP Plan. The TPO has adopted the <u>Tier II PTASP</u> into its TIP through an administrative adjustment by reference and integrated the goals measures and targets described in the 2020 Commonwealth of Virginia Tier II Group Transit Asset Management Plan, August 11, 2020 into the MPO's planning and programming process. GLTC staff has discussed these safety targets and support their inclusion in the CVTPO TIP.

Specific targets for the Tier II Group PTASP Plan are included in the table below.

МРО	CVMPO	CVMPO
Agency Name	GLTC	GLTC
Transit Mode	Fixed Route	Paratransit/ Demand Response
Fatalities (total number of reportable fatalities per year)	0	0
Fatalities (rate per total vehicle revenue miles by mode)	0	0
Injuries (total number of reportable injuries per year)	5	1
Injuries (rate per total vehicle revenue miles by mode)	Less than .5 injuries per 100,000 vehicle revenue miles	Less than .75 injuries per 100,000 vehicle revenue miles
Safety events (total number of safety events per year)	11	2
Safety events (rate per total vehicle revenue miles by mode)	Less than 1 reportable event per 100,000 vehicle revenue miles	Less than 1.5 reportable event per 100,000 vehicle revenue miles
Distance between Major Failures	15,000 miles	65,000 miles
Distance between Minor Failures	3,200 miles	10,000 miles

SECTION 5: Six-Year Airport Project Grant Fund

	FY 2021	FY 2022	FY 2023	FY 2024	FY 2025
RESOURCES					
Federal Aviation Administration Virginia Department of Aviation Local (Airport) Pay-As-You-Go	\$1,260,000 140,000	\$10,350,000 1,150,000	\$900,000 100,000	\$1,800,000 200,000	\$2,700,000 300,000
TOTAL ESTIMATED RESOURCES	\$1,400,000	\$11,500,000	\$1,000,000	\$2,000,000	\$3,000,000
PROPOSED PROJECTS North GA Development Area, Phase II (Taxiway/Apron Construction) Runway 4-22 Rehabilitation & Lighting (LED HIRL) Runway 4-22 MALSF Taxiway "B" Rehabilitation North GA Development Area, Phase III (Final Apron Construction)	1,400,000	11,500,000	1,000,000	2,000,000	3,000,000
TOTAL PROPOSED PROJECTS	\$1,400,000	\$11,500,000	\$1,000,000	\$2,000,000	\$3,000,000

APPENDIX A: Projects by Grouping

Construction: Bridge Rehabilitation/Replacement/Reconstruction

	Syst	em UPC .	Jurisdiction / Name / Description	Street(Route)	Estimate
Miscellaneous	T19026	Lynchburg District-wide	9 0000		\$0
		BRIDGE REHABILITA	TION/REPLACEMENT		
Primary	104600	Campbell County	WARDS ROAD (002	29)	\$17,161,661
		RTE 29 NBL - BRIDGE	& APPR. OVER NS RR FED. ID. NO	. (04144)	
		FROM: 0.006 MILE NO	ORTH OF RTE 679 TO: 0.513 MILES N	NORTH OF RTE 679 (0.5070 MI)	
Secondary	97711	Bedford County	0621		\$3,160,819
		RTE. 621 OVER IVY C	REEK (STR. ID 02707) - BRIDGE RE	PLACEMENT	
		FROM: 1.1 Mi. East of	Rte. 662 TO: 0.5 Mi. West of Rte. 660	(0.2500 MI)	
Secondary	51916	Bedford County	GOODE ROAD (066	68)	\$4,819,174
		#SGR Rt 668 Over NSI	RR(STR 02785) Replace Brg & Impro	ve Appro	
		FROM: 0.33 mi North o	of Rt. 702 (Prophet Rd) TO: 0.37 mi Sc	outh of Rt. 840 (Pilgrim Rd) (0.1990 MI)	
Urban	104599	Lynchburg	RICHMOND HIGHW	/AY (0029)	\$15,861,218
		RTE 29 SBL & NBL - B	R & APPR OVER NSRR FED ID 2057	79 & 20580	
		FROM: 0.320 MILES W	VEST OF NS RAILROAD TO: 0.300 M	ILES EAST OF NS RAILROAD (0.6200 MI)	
Urban	111279	Lynchburg	RICHMOND HIGHW	/AY (0029)	\$6,842,565
		#SGR - RTE 29 SBL - I	BRIDGE & APPR OVER NSRR (FED	ID 20579)	
		FROM: 0.118 MILES W	VEST OF NS RAILROAD TO: 0.096 M	ILES EAST OF NS RAILROAD (0.2140 MI)	
Construction : Brid	lge Rehabil	itation/Replacement/Red	construction Total		\$47,845,437

Construction: Rail

	Syste	em UPC Jurisc	diction / Name / Description	Street(Route)	Estimate
Miscellaneous	T23508	Lynchburg District-wide	0000		\$0
		CN RAIL			
Miscellaneous	112018	Statewide	HIGHWAY-RAIL SA	FETY (0000)	\$700,000
		Highway-Rail Safety Invento	ory Section 130 PE Only		
		FROM: Statewide TO: State	wide		
Miscellaneous	112213	Statewide	HIGHWAY RAIL SA	FETY (0000)	\$300,000
		Highway-Rail Section 130 P	re Scoping PE Only		
		FROM: Statewide TO: State	wide		
Miscellaneous	112497	Statewide	VARIOUS (0000)		\$500,000
		ENVIRONMENTAL EQ429	FORM PROCESSING CHARGE	S	
		FROM: FOR HIGHWAY/RA	IL SAFETY PROJECTS WITHOU	JT PE NUMBERS TO: ASSIGNED	
Urban	115031	Lynchburg	CHAPEL LANE (999	99)	\$450,000
		CHAPEL LANE - INSTALL F	FLASHING LIGHTS & GATES		
		FROM: OLD FOREST RD T	O: 0.220 MILE NORTH OF OLD	FOREST ROAD (0.2200 MI)	
Construction : Rail	Total				\$1,950,000

Construction: Safety/ITS/Operational Improvements

	Syst	em UPC	Jurisdiction / Name / Description	Street(Route)	Estimate
Enhancement	109730	Lynchburg	STONERIDGE STF	REET (EN16)	\$112,422
		SRTS - DEARINGTO	N ELEMENTARY SCHOOL (TAP GRA	ANT)	
		FROM: CAROLINE S	STREET TO: KIRBY STREET (0.0860 I	MI)	
Interstate	107802	Statewide	9999		\$918,907
		Incident Managemen	t Emergency Evacuation and Detour Pl	ans	
		FROM: Various TO: \	/arious		
Interstate	110551	Statewide	9999		\$362,560
		Traffic Video Expansi	ion - Statewide		
		FROM: Various TO: \	/arious		
Interstate	110912	Statewide	9999		\$813,019
		Statewide Truck Park	ing Management System - Phase 1		
		FROM: Various TO: \	/arious		
Interstate	111613	Statewide	9999		\$1,807,000
		Statewide Truck Park	ing Management System - Phase 2		
		FROM: Various TO: \	/arious		
Interstate	111892	Statewide	9999		\$0
		ATMS - Phase 1, 2, 3	3, 4		
		FROM: Various TO: V	/arious		
Interstate	114400	Statewide	9999		\$300,000
		Drone Technology Pr	oject		
		FROM: Various TO: V	/arious		
Interstate	115854	Statewide	9999		\$1,250,000
		ITTF FY20 Arterial O	perations Program Dashboard		
		FROM: n/a TO: n/a			
Interstate	115855	Statewide	9999		\$4,700,000
		ITTF FY20 High Spee	ed Communications		
		FROM: Various TO: V	/arious		
Miscellaneous	T19022	Lynchburg District-wi	de 0000		\$0
		CN: SAFETY/ITS/OP	ERATIONAL/IMPROVEMENTS		
	105101	0			<u> </u>
Miscellaneous	105481	Statewide	0000		\$1,400,000
			ris Performance Measrement System)		
		FROM: various TO: v			
Miscellaneous	109817	Lynchburg District-wi	de VARIOUS (9999)		\$515,576
		SAFETY PRESCOPI	NG - LYNCHBURG		
		FROM: VARIOUS TO			
Miscellaneous	114193	Statewide	VARIOUS (9999)		\$0
		PEDESTRIAN IMPR	OVEMENTS AT PRIORITY CORRIDOR	R STATEWIDE	
		FROM: VARIOUS TO): VARIOUS		
Primary	114093	Amherst County	NORTH AMHERST	HIGHWAY (0029)	\$2,879,985
		RTE 29 - SHOULDER	R WIDENING AND RUMBLE STRIPS (AMHERST)	
		FROM: 0.19 MILE NO (8.7700 MI)	ORTH US-29 NB ON RAMP FROM BU	S US-29 S. INT. TO: US-29 N	B AMHERST NELSON LINE
Primary	114094	Campbell County	US-29 WARDS RO	AD (0029)	\$1,338,194
		RTE 29 - SHOULDER	R WIDENING AND RUMBLE STRIPS (CAMPBELL)	
		FROM: RTE 24 TO: I	RTE 738 (4.5800 MI)		

	Syste	em UPC Jurisdiction / Name / Description Street(Route)	Estimate
Primary	109577	Amherst County RICHMOND HIGHWAY (0060)	\$711,613
		RTE 60 - CONSTRUCT SIDEWALK	
		FROM: RTE 1102 / 1112 (WASHINGTON ST / WHITEHEAD ST) TO: BUS 29 Business (0.3070 MI))
Primary	108914	Bedford County FOREST ROAD (0221)	\$8,137,995
		#HB2.FY17 Route 221 Congestion and Safety Improvements	
		FROM: Graves Mill Road TO: Gristmill Drive (0.4000 MI)	
Primary	109555	Lynchburg TIMBERLAKE ROAD (0460)	\$3,233,297
		#HB2.FY17 BUS 460 - RECONSTRUCT INTERSECTION AT RTE 622	
		FROM: 0.087 MILE WEST OF RTE 622 TO: 0.104 MILE EAST OF RTE 622 (0.1910 MI)	
Primary	111976	Campbell County LUSARDI DR / BROOKNEAL HWY / CAMPBELL HWY (0501)	\$126,079
		PM3B18 CAMPBELL COUNTY - RTE 501 - CENTERLINE RUMBLE STRIPS	
		FROM: HALIFAX / CAMPBELL COUNTY LINE TO: 0.04 MILES NORTH ROUTE 898 (TRESTLE RI	D) (23.2400 MI)
Primary	107015	Amherst County SOUTH AMHERST HIGHWAY (7029)	\$2,930,241
		BUS 29 - SHOULDER WIDENING/RUMBLE STRIPS/GR - AMHERST COUNTY	
		FROM: 0.03 MILE NORTH RTE 646 TO: 0.16 MILE NORTH RTE 661 (5.8200 MI)	
rimary	109586	Amherst County SOUTH AMHERST HIGHWAY (7029)	\$2,038,648
		BUS 29 - CONSTRUCT SIDEWALK (MADISON HEIGHTS)	
		FROM: 0.011 MILE SOUTH RTE 1054 (LAKEVIEW DR) TO: 0.01 MILE NORTH RTE 682 (WOODY MI)	'S LAKE RD) (1.4210
Primary	108054	Lynchburg District-wide VARIOUS (9999)	\$922,398
		DISTRICTWIDE - ADA COMPLIANCE CURB RAMP IMPROVEMENTS	
		FROM: VARIOUS TO: VARIOUS	
Primary	112887	Lynchburg District-wide VARIOUS (9999)	\$620,498
Primary	112887	Lynchburg District-wide VARIOUS (9999) DISTRICTWIDE CENTERLINE RUMBLE STRIP INSTALLATION	\$620,498
Primary		, ,	\$620,498
		DISTRICTWIDE CENTERLINE RUMBLE STRIP INSTALLATION	. ,
		DISTRICTWIDE CENTERLINE RUMBLE STRIP INSTALLATION FROM: VARIOUS TO: VARIOUS	. ,
-		DISTRICTWIDE CENTERLINE RUMBLE STRIP INSTALLATION FROM: VARIOUS TO: VARIOUS Lynchburg District-wide VARIOUS (9999)	. ,
Primary	113933	DISTRICTWIDE CENTERLINE RUMBLE STRIP INSTALLATION FROM: VARIOUS TO: VARIOUS Lynchburg District-wide VARIOUS (9999) DISTRICTWIDE ON-CALL RUMBLE STRIP INSTALLATION	\$620,498 \$749,968 \$7,855,088
Primary	113933 109550	DISTRICTWIDE CENTERLINE RUMBLE STRIP INSTALLATION FROM: VARIOUS TO: VARIOUS Lynchburg District-wide VARIOUS (9999) DISTRICTWIDE ON-CALL RUMBLE STRIP INSTALLATION FROM: VARIOUS TO: VARIOUS	\$749,968
Primary	113933 109550	DISTRICTWIDE CENTERLINE RUMBLE STRIP INSTALLATION FROM: VARIOUS TO: VARIOUS Lynchburg District-wide VARIOUS (9999) DISTRICTWIDE ON-CALL RUMBLE STRIP INSTALLATION FROM: VARIOUS TO: VARIOUS Amherst County WOODY'S LAKE ROAD (0682)	\$749,968
Primary Secondary	113933 109550	DISTRICTWIDE CENTERLINE RUMBLE STRIP INSTALLATION FROM: VARIOUS TO: VARIOUS Lynchburg District-wide VARIOUS (9999) DISTRICTWIDE ON-CALL RUMBLE STRIP INSTALLATION FROM: VARIOUS TO: VARIOUS Amherst County WOODY'S LAKE ROAD (0682) #HB2.FY17 RTE 682 - RECONSTRUCTION	\$749,968 \$7,855,088
Primary Secondary	113933 109550 5542	DISTRICTWIDE CENTERLINE RUMBLE STRIP INSTALLATION FROM: VARIOUS TO: VARIOUS Lynchburg District-wide VARIOUS (9999) DISTRICTWIDE ON-CALL RUMBLE STRIP INSTALLATION FROM: VARIOUS TO: VARIOUS Amherst County WOODY'S LAKE ROAD (0682) #HB2.FY17 RTE 682 - RECONSTRUCTION FROM: 0.195 MI. EAST OF RTE. BUS 29 TO: 0.776 MILE EAST OF RTE BUS 29 (0.5800 MI)	\$749,968 \$7,855,088
Primary Secondary	113933 109550 5542	DISTRICTWIDE CENTERLINE RUMBLE STRIP INSTALLATION FROM: VARIOUS TO: VARIOUS Lynchburg District-wide VARIOUS (9999) DISTRICTWIDE ON-CALL RUMBLE STRIP INSTALLATION FROM: VARIOUS TO: VARIOUS Amherst County WOODY'S LAKE ROAD (0682) #HB2.FY17 RTE 682 - RECONSTRUCTION FROM: 0.195 MI. EAST OF RTE. BUS 29 TO: 0.776 MILE EAST OF RTE BUS 29 (0.5800 MI) Campbell County LYNBROOK ROAD (0622)	\$749,968 \$7,855,088
Primary Secondary Secondary	113933 109550 5542	DISTRICTWIDE CENTERLINE RUMBLE STRIP INSTALLATION FROM: VARIOUS TO: VARIOUS Lynchburg District-wide VARIOUS (9999) DISTRICTWIDE ON-CALL RUMBLE STRIP INSTALLATION FROM: VARIOUS TO: VARIOUS Amherst County WOODY'S LAKE ROAD (0682) #HB2.FY17 RTE 682 - RECONSTRUCTION FROM: 0.195 MI. EAST OF RTE. BUS 29 TO: 0.776 MILE EAST OF RTE BUS 29 (0.5800 MI) Campbell County LYNBROOK ROAD (0622) #SMART18 #SGR - RTE 622 - RECONSTRUCTION	\$749,968 \$7,855,088 \$11,520,435
Primary Secondary Secondary	113933 109550 5542	DISTRICTWIDE CENTERLINE RUMBLE STRIP INSTALLATION FROM: VARIOUS TO: VARIOUS Lynchburg District-wide VARIOUS (9999) DISTRICTWIDE ON-CALL RUMBLE STRIP INSTALLATION FROM: VARIOUS TO: VARIOUS Amherst County WOODY'S LAKE ROAD (0682) #HB2.FY17 RTE 682 - RECONSTRUCTION FROM: 0.195 MI. EAST OF RTE. BUS 29 TO: 0.776 MILE EAST OF RTE BUS 29 (0.5800 MI) Campbell County LYNBROOK ROAD (0622) #SMART18 #SGR - RTE 622 - RECONSTRUCTION FROM: 0.004 MILE EAST OF ROUTE 683 TO: 1.231 MILE EAST OF ROUTE 683 (1.2270 MI)	\$749,968 \$7,855,088 \$11,520,435
Primary Secondary Secondary	113933 109550 5542	DISTRICTWIDE CENTERLINE RUMBLE STRIP INSTALLATION FROM: VARIOUS TO: VARIOUS Lynchburg District-wide VARIOUS (9999) DISTRICTWIDE ON-CALL RUMBLE STRIP INSTALLATION FROM: VARIOUS TO: VARIOUS Amherst County WOODY'S LAKE ROAD (0682) #HB2.FY17 RTE 682 - RECONSTRUCTION FROM: 0.195 MI. EAST OF RTE. BUS 29 TO: 0.776 MILE EAST OF RTE BUS 29 (0.5800 MI) Campbell County LYNBROOK ROAD (0622) #SMART18 #SGR - RTE 622 - RECONSTRUCTION FROM: 0.004 MILE EAST OF ROUTE 683 TO: 1.231 MILE EAST OF ROUTE 683 (1.2270 MI) Campbell County VARIOUS (1520)	\$749,968 \$7,855,088 \$11,520,435
Primary Secondary Secondary	113933 109550 5542 114091	DISTRICTWIDE CENTERLINE RUMBLE STRIP INSTALLATION FROM: VARIOUS TO: VARIOUS Lynchburg District-wide VARIOUS (9999) DISTRICTWIDE ON-CALL RUMBLE STRIP INSTALLATION FROM: VARIOUS TO: VARIOUS Amherst County WOODY'S LAKE ROAD (0682) #HB2.FY17 RTE 682 - RECONSTRUCTION FROM: 0.195 MI. EAST OF RTE. BUS 29 TO: 0.776 MILE EAST OF RTE BUS 29 (0.5800 MI) Campbell County LYNBROOK ROAD (0622) #SMART18 #SGR - RTE 622 - RECONSTRUCTION FROM: 0.004 MILE EAST OF ROUTE 683 TO: 1.231 MILE EAST OF ROUTE 683 (1.2270 MI) Campbell County VARIOUS (1520) RTES 1520 & 9070 - CONSTRUCT SIDEWALK	\$749,968 \$7,855,088 \$11,520,435 \$633,550
Primary Secondary Secondary	113933 109550 5542 114091	DISTRICTWIDE CENTERLINE RUMBLE STRIP INSTALLATION FROM: VARIOUS TO: VARIOUS Lynchburg District-wide VARIOUS (9999) DISTRICTWIDE ON-CALL RUMBLE STRIP INSTALLATION FROM: VARIOUS TO: VARIOUS Amherst County WOODY'S LAKE ROAD (0682) #HB2.FY17 RTE 682 - RECONSTRUCTION FROM: 0.195 MI. EAST OF RTE. BUS 29 TO: 0.776 MILE EAST OF RTE BUS 29 (0.5800 MI) Campbell County LYNBROOK ROAD (0622) #SMART18 #SGR - RTE 622 - RECONSTRUCTION FROM: 0.004 MILE EAST OF ROUTE 683 TO: 1.231 MILE EAST OF ROUTE 683 (1.2270 MI) Campbell County VARIOUS (1520) RTES 1520 & 9070 - CONSTRUCT SIDEWALK FROM: VARIOUS TO: VARIOUS	\$749,968 \$7,855,088 \$11,520,435 \$633,550
Primary Secondary Secondary	113933 109550 5542 114091	DISTRICTWIDE CENTERLINE RUMBLE STRIP INSTALLATION FROM: VARIOUS TO: VARIOUS Lynchburg District-wide VARIOUS (9999) DISTRICTWIDE ON-CALL RUMBLE STRIP INSTALLATION FROM: VARIOUS TO: VARIOUS Amherst County WOODY'S LAKE ROAD (0682) #HB2.FY17 RTE 682 - RECONSTRUCTION FROM: 0.195 MI. EAST OF RTE. BUS 29 TO: 0.776 MILE EAST OF RTE BUS 29 (0.5800 MI) Campbell County LYNBROOK ROAD (0622) #SMART18 #SGR - RTE 622 - RECONSTRUCTION FROM: 0.004 MILE EAST OF ROUTE 683 TO: 1.231 MILE EAST OF ROUTE 683 (1.2270 MI) Campbell County VARIOUS (1520) RTES 1520 & 9070 - CONSTRUCT SIDEWALK FROM: VARIOUS TO: VARIOUS Lynchburg GRAVES MILL ROAD (6009)	\$749,968
Primary Secondary Secondary Urban	113933 109550 5542 114091	DISTRICTWIDE CENTERLINE RUMBLE STRIP INSTALLATION FROM: VARIOUS TO: VARIOUS Lynchburg District-wide VARIOUS (9999) DISTRICTWIDE ON-CALL RUMBLE STRIP INSTALLATION FROM: VARIOUS TO: VARIOUS Amherst County WOODY'S LAKE ROAD (0682) #HB2.FY17 RTE 682 - RECONSTRUCTION FROM: 0.195 MI. EAST OF RTE. BUS 29 TO: 0.776 MILE EAST OF RTE BUS 29 (0.5800 MI) Campbell County LYNBROOK ROAD (0622) #SMART18 #SGR - RTE 622 - RECONSTRUCTION FROM: 0.004 MILE EAST OF ROUTE 683 TO: 1.231 MILE EAST OF ROUTE 683 (1.2270 MI) Campbell County VARIOUS (1520) RTES 1520 & 9070 - CONSTRUCT SIDEWALK FROM: VARIOUS TO: VARIOUS Lynchburg GRAVES MILL ROAD (6009) GRAVES MILL ROAD - INSTALL ADAPTIVE SIGNAL CONTROLS	\$749,968 \$7,855,088 \$11,520,435 \$633,550
Primary Primary Secondary Secondary Urban	113933 109550 5542 114091	DISTRICTWIDE CENTERLINE RUMBLE STRIP INSTALLATION FROM: VARIOUS TO: VARIOUS Lynchburg District-wide VARIOUS (9999) DISTRICTWIDE ON-CALL RUMBLE STRIP INSTALLATION FROM: VARIOUS TO: VARIOUS Amherst County WOODY'S LAKE ROAD (0682) #HB2.FY17 RTE 682 - RECONSTRUCTION FROM: 0.195 MI. EAST OF RTE. BUS 29 TO: 0.776 MILE EAST OF RTE BUS 29 (0.5800 MI) Campbell County LYNBROOK ROAD (0622) #SMART18 #SGR - RTE 622 - RECONSTRUCTION FROM: 0.004 MILE EAST OF ROUTE 683 TO: 1.231 MILE EAST OF ROUTE 683 (1.2270 MI) Campbell County VARIOUS (1520) RTES 1520 & 9070 - CONSTRUCT SIDEWALK FROM: VARIOUS TO: VARIOUS Lynchburg GRAVES MILL ROAD (6009) GRAVES MILL ROAD - INSTALL ADAPTIVE SIGNAL CONTROLS FROM: RTE 6073 (MCCONVILLE RD) TO: WCL LYNCHBURG (1.4900 MI)	\$749,968 \$7,855,088 \$11,520,435 \$633,550 \$462,500

	Syst	em	UPC Jurisdiction / Name / Description	Street(Route)	Estimate	
Urban	108165 Lynchburg		LIBERTY MOUNTAIN DRIVE (0906)		\$607,096	
		RTE F906 -	CONSTRUCT SIDEWALK & INSTALL ROADW	/AY LIGHTING		
		FROM: 0.02	1 MILE EAST OF RTE F907 TO: 0.176 MILE E	AST OF RTE F907 (0.1550 MI)		
Urban	8759	Lynchburg	MIDTOWN CONN.	(U000)	\$26,180,934	
		MIDTOWN (MIDTOWN CONNECTOR - NEW 2-LANE, W/ FLUSH MED., C&G,S/W.			
		FROM: INT.	RTE. 29 BUS. TO: INT. MEMORIAL AVE. (1.02	200 MI)		
Urban	109554	Lynchburg	ODDFELLOWS RO	DAD (9999)	\$16,023,177	
		#HB2.FY17 ODDFELLOWS ROAD SEGMENT B2 - RECONSTRUCTION				
		FROM: 0.10 WEST OF ROUTE 128 (MAYFLOWER DR.) TO: BUS. 29 (LYNCHBURG EXPRESSWAY) (0.4070 M				
Urban	114065	Lynchburg	OLD FOREST ROA	AD (6044)	\$844,779	
		UR 6044 - PEDESTRIAN IMPROVEMENTS (OLD FOREST ROAD)				
		FROM: UR 6	6081 (FOREST BROOK RD) TO: RTE 221 (LA	KESIDE DR) (2.2680 MI)		
Urban	109702	Lynchburg	RIVERMONT AVE	NUE (0501)	\$416,864	
		ADAPTIVE SIGNAL CONTROL - RIVERMONT AVENUE				
		FROM: UR 6012 TO: UR 6020 (1.0200 MI)				
Urban	115489	Lynchburg	RIVERMONT AVE	NUE (9999)	\$485,000	
		#SMART20 RIVERMONT AND BEDFORD AVE INTERSECTION IMPROVEMENT				
		FROM: 0.047 MILE SOUTH OF BEDFORD AVENUE TO: 0.047 MILE NORTH OF BEDFORD AVEN			RD AVENUE (0.0950 MI)	
Construction :	Safety/ITS/Ope	erational Impre	ovements Total		\$101.148.668	

Construction: Transportation Enhancement/Byway/Non-Traditional

	System	UPC Jurisdiction / Name / Description	on Street(Route)	Estimate	
Enhancement	81757 Lynchburg	NA (EN06)		\$0	
	CITY OF LY	NCHBURG - RIVERSIDE PARK MASTE	R PLAN		
	FROM: NA	TO: NA			
Enhancement	111723 Lynchburg	BLACK WAT	ER CREEK TRAIL (EN17)	\$2,000,000	
	LANGHORN	LANGHORNE ROAD TRAIL EXTENSION			
	FROM: ED F	PAGE PARKING LOT TO: LINKHORNE I	MIDDLE SCHOOL (0.5000 MI)		
Enhancement	17595 Amherst	NA (EN97)		\$0	
	TOWN OF A	TOWN OF AMHERST - DEPOT RELOCATION & RENOVATION			
	FROM: NA	TO: NA			
Miscellaneous	T19016 Lynchburg D	vistrict-wide 0000		\$0	
	CN: TRANS	PORTATION ENHANCEMENT/BYWAY/	OTHER NON-TRADITIONAL		
 Construction:Trai	nsportation Enhancemen	t/Byway/Non-Traditional Total		\$2,000,000	

Maintenance: Preventive Maintenance and System Preservation

	System	UPC Jurisdic	tion / Name / Description	Street(Route)	Estimate
Miscellaneous	T14716 Lynchburg	District-wide	0000		\$60,798,374
	STIP-MN	Lynchburg: Preventi	ve MN and System Preserva	ation	
Maintenance : Pre	ventive Maintenance a	and System Preserva	ation Total		\$60,798,374

Maintenance: Preventative Maintenance for Bridges

			_	
	System	UPC Jurisdiction / Name / Desc	ription Street(Route)	Estimate
Miscellaneous	T14715 Lynchburg Dist	rict-wide 0000		\$17,615,173
	STIP-MN Lync	hburg: Preventive MN for Bridges		
Maintenance : Pre	eventive Maintenance for Br	idges Total		\$17.615.173

Maintenance: Traffic and Safety Operations

	System	UPC Jurisdiction	/ Name / Description	Street(Route)	Estimate
Miscellaneous	T14714 Lynchburg	g District-wide	0000		\$5,786,713
	STIP-MN	Lynchburg: Traffic and	Safety Operations		
Maintenance · Tra	iffic and Safety Onerat	ions Total			\$5 786 713

Lynchburg MPO Total	\$237,144,365
---------------------	---------------

APPENDIX B: Statement of Certification and Resolution of Adoption



METROPOLITAN TRANSPORTATION PLANNING PROCESS SELF-CERTIFICATION STATEMENT

In accordance with 23 CFR 450.336, the Virginia Department of Transportation and the Central Virginia Transportation Planning Organization for the Lynchburg urbanized area hereby certify that the transportation planning process is being conducted in accordance with all applicable requirements of:

- 23 U.S.C. 134, 49 U.S.C. 5303, and 23 CFR part 450 Subpart C (Metropolitan Planning);
- In nonattainment and maintenance areas, sections 174 and 176 (c) and (d) of the Clean Air Act, as amended (42 U.S.C. 7504, 7506 (c) and (d)) and 40 CFR part 93 (Conformity Determination);
- Title VI of Civil Rights Act of 1964, as amended (42 U.S.C. 2000d-1), 49 CFR part 21;
- 49 U.S.C. 5332 prohibiting discrimination on the basis of race, color, creed, national origin, sex, or age in employment or business opportunity;
- Section 1101(b) of the FAST ACT (Pub. L. 114-357) and 49 CFR part 26 regarding the involvement of disadvantaged business enterprises in USDOT funded projects (DBE Involvement);
- 23 CFR part 230, regarding the implementation of an equal employment opportunity program on Federal and Federal-aid highway construction contracts;
- The provisions of the Americans with Disabilities Act of 1990 (42 U.S.C. 12101 et seq.) and 49 CFR parts 27, 37, and 38;
- The Older Americans Act, as amended (42 U.S.C. 6101), prohibiting discrimination on the basis of age in programs or activities receiving Federal financial assistance;
- 9) Section 324 of Title 23, U.S.C., regarding the prohibition of discrimination based on gender; and

 Section 504 of the Rehabilitation Act of 1973 (29 U.S.C. 794) and 49 CFR part 27 regarding discrimination against individuals with disabilities

Central Virginia TPO	Virginia Department of Transportation
They there	Les March
Signature	Signature
Secretary, CVTPO	DETECT YOUTH MANAGER
Title	Title
1 July 2020	7.15.2020
Date	Date



RESOLUTION OF THE CENTRAL VIRGINIA TRANSPORTATION PLANNING ORGANIZATION TO ADOPT THE CENTRAL VIRGINIA TRANSPORTATION IMPROVEMENT PROGRAM

FISCAL YEARS 2021 - 2024

WHEREAS, the Transportation Improvement Program is required to be submitted to the Virginia Department of Transportation for inclusion in the State Transportation Improvement Program; and,

WHEREAS, inclusion of transportation projects in the Transportation Improvement Program is a condition of federal participation in the funding of that project; and,

WHEREAS, the Transportation Improvement Program has been prepared to initiate review by the Central Virginia Transportation Planning Organization of proposed transportation improvements for fiscal years 2021 – 2024; and,

WHEREAS, the Transportation Technical Committee has reviewed this document and has recommended that the Central Virginia Transportation Planning Organization forward the Transportation Improvement Program to the Virginia Department of Transportation for inclusion in the State Transportation Improvement Program.

NOW, THEREFORE, BE IT RESOLVED THAT, the Central Virginia Transportation Planning Organization, in regular session, does hereby duly adopt the Central Virginia Transportation Improvement Program Fiscal Years 2021 – 2024.

ADOPTED this 18th day of June 2020 by the Central Virginia Transportation Planning Organization.

ATTESTED BY:

CERTIFIED BY:

Gary F. Christie, Secretary

Central Virginia Transportation Planning

Organization

Edgar J. T. Perrów, Jr., Chair

Central Virginia Transportation Planning

Organization

APPENDIX C: Performance Based Planning and Programming

The two most recent federal transportation laws, MAP-21 and FAST Act establish performance measure requirements to ensure States and Transportation planning organizations (MPOs) are investing transportation funds in projects that collectively will contribute towards the achievement of national goals. The USDOT recently published new rules for States and MPOs to collect data and establish performance targets that will support performance and outcome-based investment decisions.

The new federal performance measurement requirements focus on three main areas – safety, asset management (maintenance), and system performance. Safety measures are associated with highway fatalities and injuries as well as transit fatalities; injuries; and incidents such as derailments, collisions, and fires. Asset management measures are associated with the condition of roads and bridges while system measures are associated with congestion and reliability.

From the 23 CFR 450, Subpart B:

Prior to May 27, 2018, a State may adopt a long-range statewide transportation plan that has been developed using the SAFETEA-LU requirements or the provisions and requirements of this part.

On or after May 27, 2018, FHWA/FTA may only approve a STIP update or amendment that a State has developed according to the provisions and requirements of this part, regardless of when the State developed the STIP.

On or after May 27, 2018, a State may make an administrative modification to a STIP that conforms to either the SAFETEA-LU requirements or to the provisions and requirements of this part.

Two years from the effective date of each rule establishing performance measures under 23

U.S.C. 150(c), 49 U.S.C. 5326, or 49 U.S.C. 5329, FHWA/FTA will only approve an updated or amended STIP that is based on a statewide transportation planning process that meets the performance-based planning requirements in this part and in such a rule.

On October 1, 2016 Virginia submitted to the U.S. Secretary of Transportation the required Initial State Performance Report. This report describes performance management efforts currently underway in Virginia and highlights the State's commitment to investing limited transportation funds in the best manner possible. Virginia is currently reviewing the Final Rules associated with the performance measure requirements; along with available data sources to determine the best manner in which to establish the required performance targets.

VDOT will work with DRPT, TPB, MPOs, PDCs, and other agencies to discuss the methodology, assumptions, and possible targets. Comments from all stakeholders will be considered when determining the performance measures, data sets, methodology, and targets. Statewide performance targets will be set first, in accordance with federally established compliance dates, followed by MPO establishment of performance targets.

In future years the STIP will describe, to the maximum extent possible, the anticipated effect of the STIP toward achieving the performance targets in the following program areas: National Highway Performance Program (NHPP), Highway Safety Improvement Program (HSIP), Congestion Mitigation and Air Quality Improvement Program (CMAQ), and Freight Movement, along with reference to associated state plans, (i.e. State Asset Management Plan, Strategic Highway Safety Plan (SHSP), State Freight Plan, etc.)

Additional information on performance management and performance measures may be found on FHWA's Transportation Performance Management site located here: https://www.fhwa.dot.gov/tpm/.

Safety Performance Measures

Performance Targets

In accordance with the requirements of MAP-21 and the FAST Act, Virginia has established safety performance objectives as published in <u>Virginia's 2017 - 2021Strategic Highway Safety Plan (SHSP)</u> and, starting in 2017, annual targets in the Highway Safety Improvement Program (HSIP) Annual Report. The SHSP performance measure objectives are indicated in Table 1 below.

Table 1: 2017 – 2021 SHSP Safety Performance Objectives

	Performance Target	Per Year Reduction
1	Number of Fatalities	2%
2	Rate of Fatalities per 100 Million Vehicle Miles Travelled	3%
3	Number of Serious Injuries	5%
4	Rate Serious Injury Million Vehicle Miles Travelled	7%
5	Number of Non-Motorized Fatalities and Non-Motorized Serious	4%

For safety performance measures 1, 2, and 3, annual targets are developed collaboratively by the Department of Motor Vehicles (DMV) Highway Safety Office (HSO) and VDOT HSIP staff.¹ The DMV HSO includes these measures in their Highway Safety Plan submitted to the National Highway Traffic Safety Administration (NHTSA) every June.

The Commonwealth Transportation Board approves all five annual targets and VDOT includes these in the HSIP Annual Report submitted to FHWA every August. Within 180 days of VDOT's annual report submission to FHWA, MPOs must indicate their support of the state targets or submit their unique regional targets for one or more of the safety measures.

Connection to Other Performance Based Planning Documents

The federally required SHSP, a five-year multi-agency comprehensive plan focused on reducing fatalities and serious injuries on all public roads, serves as the coordinating document for other plans

¹ It is a federal requirement that safety performance measures 1, 2, and 3 are identical targets for NHTSA's Highway Safety Grants Program and FHWA's Highway Safety Improvement Program. This requirement allows States to align their safety performance targets and work collaboratively to achieve them.

and programs that involve traffic safety. This coordination involves the long-range statewide transportation plan (LRSTP), the metropolitan transportation plans (MTP), and three plans that implement parts of the SHSP – the Highway Safety Plan (HSP), the HSIP, and the Commercial Vehicle Safety Plan (CVSP). This integration is important for improving overall safety coordination amongst various partners and leads to more comprehensive transportation safety planning.

The LRSTP, VTrans2040, guides the state's investment decisions for transportation improvements. Safety and performance management is included in the VTrans2040 Vision, Goals & Objectives, and Guiding Principles:

Guiding Principle 2: Ensure Safety, Security, and Resiliency – Provide a transportation system that is safe for all users, responds immediately to short-term shocks such as weather events or security emergencies, and adapts effectively to long-term stressors such as sea level rise.

Guiding Principle 5: Ensure Transparency and Accountability, and Promote Performance Management – work openly with partners and engage stakeholders in project development and implementation, and establish performance targets that consider the needs of all communities, measure progress towards targets, and to adjust programs and policies as necessary to achieve the established targets.

Goal C: Safety for All Users – provide a safe transportation system for passengers and goods on all travel modes.

Objectives:

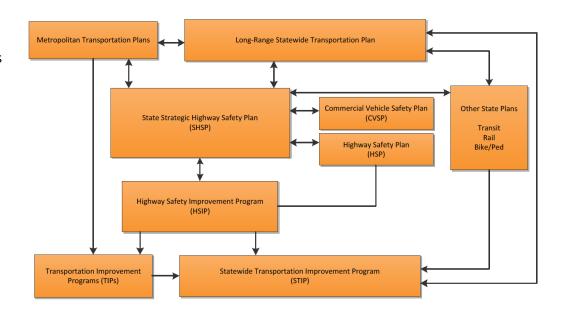
Reduce the number and rate of motorized fatalities and serious injuries.

Reduce the number of non-motorized fatalities and injuries.

MTPs are similar to the LRSTP however a MTP covers a specific metropolitan planning area. MTPs include goals and objectives for their respective areas/regions and identify strategies for advancing long-term transportation investments in a specific region.

The HSP is an annual plan to address highway user behaviors that will improve safety through education and enforcement campaigns. The HSP and associated NHTSA grants are administered through the Highway Safety Office at the DMV. Furthermore, each year Virginia State Police (VSP) submits a Commercial Vehicles Safety Plan (CVSP) to Federal Motor Carrier Safety Administration as a requirement of obtaining related enforcement grants.

The relationship between the various plans and programs is shown here:



Projects in the STIP are directly linked to the safety objectives outlined in the SHSP through the strategies and actions that are priorities in Virginia.

Funding for Safety Projects

Safety targeted improvements are implemented through HSIP projects. Each year Virginia is allocated ~\$55 Million for HSIP and \$5 Million for Railway Grade Crossing improvements. Virginia is also subject to a Penalty Transfer provision, Section 154 "Open Container", such that 2.5% of NHPP funds are reserved for either NHTSA Alcohol-Impaired Driving or HSIP projects. The State determines what proportion goes to each program. Of the HSIP funds, about 10 percent is set aside for non-motorized safety projects and 20 percent of the remainder for improvements on locally-maintained roadways.

How do Safety Projects get selected for Inclusion in the STIP? The HSIP project planning and delivery follows these steps:

Each year highway segment and intersection locations that have the highest potential for safety improvement are identified based on the previous five years of traffic crash and volume data. These above average crash locations are provided to the VDOT Districts to determine appropriate locations and countermeasures for HSIP funding. The potential for vehicle-train crashes at each at-grade railroad crossing is also distributed.

HSIP project proposals are submitted through the SMART Portal for the appropriate safety program.

VDOT and locality submitted HSIP proposals are reviewed and prioritized based on the number of targeted crashes and the benefit to cost ratio or the potential risk reduction for non-motorized and rail highway grade crossing improvements.

Projects are selected and programmed for the last two or three years of the SYIP. At present there are over \$100 million of safety improvement proposals, with an expected benefit, that remain unfunded.

In recent years, programmed priority HSIP projects have shifted from being higher cost spot intersection and segment improvements to lower cost systemic improvements that target specific crash types and/or roadway characteristics that are factors in crashes across the network.

Examples of systemic improvements include traffic signal devices and timing at intersections and curve signing, higher friction surfaces and rumble strips on segments.

Safety improvements are also included within projects funded with non-HSIP funds. The SMART SCALE scoring and prioritization process for inclusion of projects in the SYIP, considers safety benefits from improvements addressing travel of all modes. Many of the large SMART SCALE projects, upon completion, will have distinct impacts on safety performance in the Commonwealth. In addition, projects funded through other state and federal sources in the SYIP, such as the Transportation Alternatives Program, including Safe Routes to School grants, Revenue Sharing, and even some CMAQ and maintenance projects, will also have crash reduction benefits that contribute to improved safety performance.

Thus, the funding to meet Virginia's safety objectives and targets is allocated to projects in the CTB approved SYIP, and is consistent with VTrans2040. Since the SYIP is the foundation for the STIP, the

program of projects in the STIP demonstrates support to achieve Virginia's safety objectives and targets and is consistent with Virginia's SHSP and the HSIP.	performance

Transit Asset Management

The two most recent federal transportation laws, MAP-21 and FAST Act, establish performance measure requirements to ensure states and Transportation planning organizations (MPOs) are investing transportation funds in projects that collectively will contribute towards the achievement of national goals. The USDOT recently published new rules for states and MPOs to collect data and establish performance targets that will support performance and outcome-based investment decisions.

The new federal performance measurement requirement for transit agencies focuses on one area: transit asset management (TAM). The measures look specifically at the percentage of revenue vehicles that have exceeded their Useful Life Benchmark (ULB), the percentage of non-revenue and service vehicles that have exceeded their ULB, and percentage of facilities with a condition below 3.0 on the Federal Transit Administrator's TERM Scale. All transit agencies receiving grants from the FTA are required to complete a TAM plan. The FTA has established two tiers of agencies based on size parameters.

A Tier I agency operates rail, OR has 101 vehicles or more all fixed route modes, OR has 101 vehicles or more in one non-fixed route mode.

A Tier II agency is a subrecipient of FTA 5311 funds, OR is an American Indian Tribe, OR has 100 or less vehicles across all fixed route modes, OR has 100 vehicles or less in one non-fixed route mode.

The Department of Rail and Public Transportation (DRPT) has opted to sponsor a group TAM plan for Tier II providers. Tier I providers are not eligible for group plans.

For further details, refer to the plan of the Greater Lynchburg Transit Company.

For Tier II providers under the DRPT Group Plan, any Transportation Improvement Program (TIP) document or Metropolitan Transportation Plan (MTP) adopted after October 1, 2018 will be in compliance with the TAM Plans developed by DRPT and adopted by the Tier II transit providers within the MPO as well as the regional performance measures adopted by the MPO as a whole. The performance measurements and the targets can be found in the DRPT *Group Transit Asset Management Plan*.

The Central Virginia Transportation Planning Organization's planning process will integrate, either directly or by reference, the goals, objectives, performance measures, and targets described in the applicable Tier I and Tier II group plan.

Pavement and Bridge Performance Measures

Performance Targets

In accordance with the requirements of MAP-21 and the FAST Act, Virginia has established pavement and bridge condition performance targets as reported in Virginia's Baseline Performance Period

Report for 2018-2021.² This report, submitted to FHWA in October 2018, satisfies the federal requirement that State DOTs submit a Baseline Performance Period Report to FHWA by October 1st of the first year in a performance period. Performance measures for pavement condition are required for the National Highway System (NHS), while bridge condition requirements relate to structures identified as part of the National Bridge Inventory on the NHS. The pavement condition measures and established performance targets for the 2018- 2021 performance period are indicated in Table 1 below.

Table 1: Pavement Condition Measures and Performance Targets

Interstate Pavement Condition Measures ³	CY 2018-2019	CY 2018-2021
Percentage of Pavements in Good Condition	N/A ⁴	45.0%
Percentage of Pavements in Poor Condition	N/A ³	3.0%
Non-Interstate NHS Pavement Condition Measures ⁵	2018-2019	2018-2021
Percentage of Non-Interstate Pavements in Good	25.0%	25.0%
Percentage of Non-Interstate Pavements in Poor	5%	5.0%

Bridge condition measures and established performance targets for the 2018-2021 performance period are indicated in Table 2 below.

Table 2: NHS Bridge Condition Measures and Performance Targets

NHS Bridge Condition Measures	CY 2018-2019	CY 2018-2021
	Two Year Target	Four Year Target
Percentage of Deck Area of NBI Bridges on the NHS in Good	33.5%	33.0%
Percentage of Deck Area of NBI Bridges on the NHS in Poor	3.5%	3.0%

performance targets are based on a single distress, IRI. However, Federal guidance outlined in a September 27, 2018 Memorandum on State DOT Targets for Non-Interstate NHS Pavement Measures allows for the use of full distress data when reporting Non-Interstate NHS performance targets. Given the availability of full distress data, Virginia has chosen this approach and reported performance targets for Non-Interstate NHS pavements based on all four distresses. This allows for consistency in assessing the condition and setting performance targets for both Interstate and Non-Interstate NHS pavements.

² Virginia's Baseline Performance Period Report data is through December 2017

³ Interstate condition measures are based on four distresses: International Roughness Index (IRI), cracking, rutting, and faulting.

⁴ During this first performance period, States are not required to establish 2-year targets for interstate pavements;

however, Virginia has chosen to establish performance targets and are 45.0% and 3.0% for percentage of pavements in good and poor condition, respectively.

⁵ During this first performance period, Federal requirements for Non-Interstate NHS pavement condition and

Background/History

Virginia's history of monitoring asset conditions and utilizing performance information to determine investment strategies based on available funding levels spans over 10 years for pavements and bridges.

VDOT maintains a comprehensive inventory of all pavement and bridges on the state-maintained network. This inventory, which includes location, maintenance responsibility, ownership, and current condition or inspection information, serves as the foundation for life cycle planning, performance forecasting, maintenance and rehabilitation needs estimation, as well as prioritization of work to maximize asset life given available funding. Condition information is also important for communicating with external stakeholders, including the general public.

VDOT's commitment to responsible Transportation Asset Management (TAM) practice is demonstrated through VDOT's annual condition data collection programs and its establishment and publication of network level pavement and bridge performance goals. VDOT's current condition measures and performance goals have been in place for many years and are fully integrated into VDOT's budgeting process and investment strategies.

The federal pavement and bridge performance measures apply to a limited portion of the network for which VDOT is responsible (less than 15% of all lane miles and 18% of the bridge inventory).

Connection to Other Performance Based Planning Documents

VTrans, the state's long-range multimodal plan, provides the overarching vision and goals for transportation in the Commonwealth. The long-range plan provides a vision for Virginia's future transportation system and defines goals, objectives, and guiding principles to achieve the vision. It also provides direction to state and regional transportation agencies on strategies and policies to be incorporated into their plans and programs. The most recent approved long-range multimodal plan is VTrans2040.

Performance management, specifically as it relates to pavements and bridges, is included in the VTrans2040Vision, Goals & Objectives, and Guiding Principles as noted below:

- Guiding Principle 5: Ensure Transparency and Accountability, and Promote Performance
 Management Work openly with partners and engage stakeholders in project development
 and implementation, and establish performance targets that consider the needs of all
 communities, measure progress towards targets, and to adjust programs and policies as
 necessary to achieve the established targets.
- **Goal D:** Proactive System Management maintain the transportation system in good condition and leverage technology to optimize existing and new infrastructure.
 - Objectives:
 - Improve the condition of all bridges based on deck area.

Increase the lane miles of pavement in good or fair condition.

Virginia's federally required Transportation Asset Management Plan (TAMP) presents pavement and bridge inventory and conditions, along with the Commonwealth's performance objectives, measures, and associated risks as they relate to the federal requirements. Asset funding, investment strategies, forecasts, goals, and gaps are also included. The TAMP is specific to the NHS and provides the Commonwealth's Transportation Asset Management (TAM) processes and methodology to meet federal requirements. Pavement and bridge projects included in the STIP are consistent with Virginia's reported TAM processes and methodology.

The program of projects in the STIP are directly linked to the pavement and bridge objectives outlined in VTrans2040 and the TAMP through the strategies and actions that are priorities in Virginia.

Funding for Pavement and Bridge Projects

There are two key funding sources for pavement and bridge projects, the Highway Maintenance and Operations Fund (HMOF) and State of Good Repair (SGR) program funds. The pavement and bridge funding is used for differing projects from routine maintenance to reconstructive work. Funds are allocated to pavement and bridge projects based on an annual needs assessment process supported by a data-driven prioritization and selection process. The prioritization process is the same for the various funding sources; however, the State of Good Repair program funds are designated for deteriorated pavements and structurally deficient bridges.

The SGR program requires funds be distributed proportionality between VDOT and localities, based on assessed needs. More details, including the requirements for pavements and bridges, and the SGR prioritization process methodology, can be found at: State of Good Repair for Bridges and Local Assistance Funding Programs.

VDOT has developed a robust asset management program, placing maintenance of the transportation network at the forefront of VDOT's investment decisions. This commitment to responsible asset management practice is demonstrated through VDOT's annual collection of condition data on pavements and bridges along with its establishment and publication of network-level pavement and bridge performance targets. For more than a decade, VDOT has monitored pavement and bridge conditions using performance information (measures and targets) to determine investment strategies based on available funding levels.

In the annual needs assessment process, VDOT assesses 100% of the pavement network on Virginia's Interstate and Primary systems and approximately 20% of the Secondary system. In 2016, VDOT assessed 100% of the Secondary pavement network to create a condition baseline. The pavement condition data is compiled, analyzed and reviewed to report the optimized needs at a roadway system and district level. VDOT's pavement program selects resurfacing projects, in relation to needs, and optimizes the timing of projects through a data-driven pavement management system.

For bridges, VDOT follows national standards in performing safety inspections and determining general condition of the structures. Condition assessments are performed by certified safety inspection personnel. The inspection program requires a qualified inspector to complete a "handson" review of the structure or bridge during each inspection. By federal regulation, VDOT is required to conduct detailed inspections of NBI structures at intervals not to exceed 24 months. VDOT uses

BrM software to store bridge condition and inventory data for each structure and to program, schedule, and track bridge and structure inspections. The data collected during inspections allows VDOT to use a proactive approach to maintenance.

Preventive maintenance and timely intervention repairs are performed to avoid and slow deterioration that leads to greater rehabilitation or replacement cost. Virginia's bridge maintenance program is large and complex, so in order to direct its efforts more easily, performance targets have been developed.

VDOT uses a prioritization process when determining funding for the pavement and bridge programs and prioritizes work ranging from preventative maintenance to replacement. The prioritization processes take into account similar factors such as condition, cost effectiveness, maintenance history, and traffic volumes. While the systematic prioritization processes are a guide to assist in funding projects, districts direct the work performed as the local experts.

How do Pavement and Bridge Projects get selected for Inclusion in the STIP? As noted above, the funding to meet Virginia's pavement and bridge objectives and targets is allocated to projects in the CTB-approved SYIP and is consistent with VTrans2040. Each spring, the public is invited to comment on projects included in the draft SYIP prior to CTB approval. Since the SYIP is the foundation for the STIP, the program of projects in the STIP demonstrates support to achieve Virginia's pavement and bridge performance objectives and targets and is consistent with Virginia's TAMP.

Highway System Performance

Performance Targets

In accordance with the requirements of MAP-21 and the FAST Act, Virginia has established performance targets for three reliability performance measures to assess the Highway System Performance. All three measures are included in Virginia's Baseline Performance Period Report for 2018-2021 which was submitted to FHWA in October 2018. This report satisfies the federal requirement that State DOTs submit a Baseline Performance Period Report to FHWA by October 1st of the first year in a performance period and establishes baseline performance as of December 31, 2017.

Performance of the NHS is measured by the level of travel time reliability. The travel time reliability performance measures and performance targets for the 2018-2021 performance period are indicated in Table 1 below.

Table 1: National Highway System Travel Time Reliability Performance Measures and Targets

NHS Travel Time Reliability Performance	CY 2018-2019	CY 2018-2021
	Two Year Target	Four Year Target
Percent of Person Miles Traveled on the Interstate That Are Reliable Percent of Person Miles Traveled on the Non-Interstate NHS That Are		82.0% 82.5%

The assessment for freight reliability is based on the truck travel time reliability index. The truck travel time reliability performance measure and performance targets for the 2018-2021 performance period are indicated in Table 2 below.

Table 2: Freight Reliability Performance Measure and Targets

Truck Travel Time Reliability Performance	CY 2018-2019	CY 2018-2021
	Two Year Target	Four Year Target

The Commonwealth Transportation Board (CTB) approves the performance measures and targets developed for Virginia's surface transportation network. Such targets, including those for Highway System Performance, are linked to the goals and objectives in Virginia's long-range transportation plan, or VTrans.

Connection to Other Performance Based Planning Documents

VTrans, the state's long-range multimodal plan, provides the overarching vision and goals for transportation in the Commonwealth. The long-range plan provides a vision for Virginia's future transportation system and defines goals, objectives, and guiding principles to achieve the vision. It also provides direction to state and regional transportation agencies on strategies and policies to be incorporated into their plans and programs. The most recent approved long range multimodal plan is VTrans2040.

⁶ During this first performance period, States are not required to establish 2-year targets for the Non-Interstate NHS reliability measure.

VTrans2040 identifies the most critical transportation needs in Virginia to ensure the overarching transportation goals in the long-range plan are achieved. The screening process was informed by a data-driven approach that considers highway system performance measures and targets in addition to other performance indicators.

Performance management, as it relates to the reliability of the NHS and freight, is included in the VTrans2040Vision, Goals & Objectives, and Guiding Principles as noted below:

- Guiding Principle 4: Consider Operational Improvements and Demand Management First.
 Maximize capacity of the transportation network through increased use of technology and operational improvements as well as managing demand for the system before investing in major capacity expansions.
- Goal A Economic Competitiveness and Prosperity: invest in a transportation system that supports a robust, diverse, and competitive economy.
 - Objectives:
 - Reduce the amount of travel that takes place in severe congestion.
 - Reduce the number and severity of freight bottlenecks.
 - Improve reliability on key corridors for all modes.
- Goal B Accessible and Connected Places: increase the opportunities for people and businesses to efficiently access jobs, services, activity centers, and distribution hubs.
 - Objectives:
 - Reduce average peak-period travel times in Transportation areas.
 - Reduce average daily trip lengths in Transportation areas.
 - Increase the accessibility to jobs via transit, walking and driving in Transportation areas.

Additionally, the Virginia Freight Element (VFE), a component of VTrans2040, discusses freight system trends, needs, and issues. The VFE also includes freight policies, strategies, and performance measures that guide Virginia's freight-related investment decisions.

Projects included in the STIP are directly linked to the Highway System Performance objectives outlined in VTrans2040 and associated needs analysis, and the VFE through the strategies and actions that are priorities in Virginia.

Funding for Highway System Performance Projects

SMART SCALE, Virginia's data-driven prioritization process for funding transportation projects, considers the potential of a project to improve reliability. In order to be considered for SMART SCALE, a project must first meet a need identified in VTrans2040, thus strengthening the connection between the planning and programming processes. Congestion mitigation, safety, accessibility, economic development, environment, and land use are the factors used to score SMART SCALE projects. Freight considerations are included in the economic development factor.

The FAST Act established a National Highway Freight Program, including a freight-specific funding program to highlight the focus on freight transportation needs. Projects eligible for National Highway Freight Program (NHFP) funding must contribute to the efficient movement of freight on the National Highway Freight Network (NHFN) and be included in the VFE. VDOT uses NHFP funding to construct freight beneficial projects identified through the SMART SCALE process.

SMART SCALE screening and scoring results, along with public feedback and CTB guidance, are used to develop the SYIP.

Other projects selected for funding are subject to program specific prioritization processes approved by the CTB. All funding (federal, state, and other sources) for transportation projects are allocated to projects in the CTB approved SYIP.

How do Highway System Performance Projects Get Selected for Inclusion in the STIP? As noted above, the funding for all transportation projects, including funding for projects to meet Virginia's NHS system performance and freight movement targets is allocated to projects in the CTB approved SYIP, and is consistent with VTrans2040 and the VFE. Since the SYIP is the foundation of the STIP, the program of projects in the STIP demonstrates support to achieve Virginia's NHS and Freight Reliability performance objectives and targets.